THUNDRIDGE



THUNDRIDGE NEIGHBOURHOOD PLAN

Submission Version

2018 - 2033

Consultation Statement



THUNDRIDGE NEIGHBOURHOOD PLAN CONSULTATION STATEMENT

1. Background

- 1.1 Thundridge Parish Council recognised the benefits of having a Neighbourhood Plan (NP) for the parish and committed to the process in May 2016. The parish council engaged the services of neighbourhood planning consultants Jacqueline Veater and Jed Griffiths to provide technical advice and assist in the management of the project. It was decided that a separate Thundridge Neighbourhood Plan Steering Group (TNPSG) would be formed, supported by and reporting to the parish council.
- 1.2 The parish council publicised an initial meeting throughout the parish to gather volunteers to form the TNPSG. Some of the group who attended were parish councillors, but the majority were residents of the parish keen to help guide the future of their community. Over the course of the preparation of the Plan, various members of the group joined and left, but the purpose and direction remained constant.
- 1.3 The initial meeting was held on 8th August 2016 at Standon Green End Farm, at which an Advisory Committee was set up to oversee the preparation of the Plan on behalf of the parish council. A constitution was agreed and a project plan formalised and topics and issues which the Neighbourhood Plan might need to cover were discussed. During that meeting the following sub groups were formed:
 - Housing
 - Environment
 - Facilities and Services
 - Infrastructure
 - Communications.

Subsequently the Infrastructure sub group was merged with Facilities and Services.

2 Consultation Process

2.1 Community engagement and involvement was identified by the Advisory Committee as a key element in the preparation of the Plan. A small Communications Group was formed, with the purpose of informing the public and arranging consultation events. Throughout the process, extensive use was made of the popular parish magazine - Village Life. To ensure maximum coverage, the issue in which the initial article about the NP appeared was partly sponsored by the parish council so that it was delivered to every household in the parish.

See Appendix 1 for copies of articles that appeared in Village Life.

Updates and information on the plan were also published on the parish council's website https://www.thundridgeparishcouncil.org.uk

2.2 A separate website domain (tpndp.org) was also registered - this was used to create simple URLs for publicity, which were then redirected to the relevant page on the parish

council website (see examples of this in the content of Appendix 1). An email address was made available for enquiries, and a dedicated mobile phone number was set up. Local Facebook groups were also used to publicise events and key milestones.

- 2.3 To further publicise meetings and other key events, fliers were delivered by hand to every household. Posters were put up in key locations around the parish, as well as several large banners (for examples of publicity see Appendix 2). Meetings of the TNPSG were publicised around the parish and were open to the public, with an agenda item specifically to allow public discussion.
- 2.4 At any public meetings that were held, when signing in, parishioners were encouraged to give their email address along with their permission to use their addresses in connection with Neighbourhood Planning matters. Email addresses were also gathered during the survey. These email addresses were added to a mailing list which was used to further publicise the NP.

3 Timeline

Public Open Events - 22nd & 25th Feb 2017

3.1 Once the TNPSG was formed, the first key event was an initial public meeting to communicate with parishioners and encourage involvement in the NP. Two events were held early in 2017 - one in High Cross Village Hall on Wednesday 22nd February, the second in Thundridge Village Hall on Saturday 25th February. Members of the TNPSG and the parish council were present at both events to talk with parishioners, explain more about what the NP could offer the parish and set it in an historical perspective. Local people were informed about the Neighbourhood Plan process and their opportunities to comment. They were also asked to give their opinions on the planning issues which were of most concern to them and asked to respond to the survey which was launched at the events.

Survey - March 2017

- 3.2 The initial public meeting was also used to prepare residents for the Survey that followed shortly afterwards. As soon as the TNPSG subgroups were formed, work began on research and design of the survey questions. The questions went through several stages of internal review, then were also reviewed by the parish council until a final version was produced (see Appendix 3).
- 3.3 The comprehensive survey form was set out as a series of structured questions relating to the main issues which had emerged from the initial work of the topic groups. These concerned housing, business and employment, the environment, facilities and services along with transport and parking. Respondents were also invited to contribute their general views about the parish and matters relating to its planning.



3.4 The Neighbourhood Plan Survey was printed and hand delivered by volunteers to every household in the parish, with a closing date of 3rd April 2017. An online version of the survey was also created using

https://www.smartsurvey.co.uk. Parishioners were encouraged to complete the survey online, but to ensure maximum response levels, survey posting boxes were also placed at key locations in the parish. Articles in Village Life were published to promote the survey and remind parishioners to return their completed responses.

3.5 Completed surveys were collected regularly to keep tabs on response level. Part way through the survey period,

reminder posters were put up throughout the parish. The result of this sustained publicity was an excellent response of 215 - equivalent to more than 32%. A separate modified survey was also sent out to local businesses.

Survey Analysis

- 3.6 Once the survey responses had all been gathered, they were transcribed onto the online tool to allow analysis. Data was supplied to the subgroups and used to form the evidence base for the emerging NP.
- 3.7 A clear message was provided, both from the survey and the open events, about residents' concerns. The main issues mentioned were as follows:
- General views about keeping Thundridge, Wadesmill, and High Cross as distinctive communities, set in peaceful countryside
- A resistance to more housing, but support for specific types of units for local needs
- A concern about design quality in housing
- Protection and enhancement of the rural environment, including green spaces, cherished views, wildlife, and the River Rib
- A need to improve public transport
- Support for local business
- A need to upgrade broadband and mobile phone networks.
- 3.8 A workshop session was held in May 2017 to agree outcomes and next steps based on the survey evidence (Appendix 3a).

Vision Statement

- 3.9 Discussion on a vision statement for the NP was held at an early stage, but it was felt that the statement should reflect the views of the parishioners and thus could not be written at that point. The survey responses were therefore key in producing the final vision statement for the NP.
- 3.10 A workshop was arranged for all members of the Advisory Committee at the "Feathers" Hotel, Wadesmill, on Monday 15th May 2017 during which they discussed and agreed a draft vision for the Neighbourhood Plan.

3.11 The finalised vision statement reads:

"The Thundridge Neighbourhood Plan will guide the future development and evolution of the villages and hamlets of our rural parish over the next 15 years and retain its separation from the town of Ware. It will conserve the traditional and tranquil character of the parish, and be inspirational in planning its future and so ensuring an attractive, safe, sociable and sustainable community in which to live and work."

3.12 The vision statement was used on publicity materials and displayed prominently at all consultation events and received much positive feedback and agreement from parishioners.

Consultation Event 11th November 2017

- 3.13 Using the survey results and other evidence gathered by the sub groups, the NP began to take shape. A consultation event was arranged at the Thundridge Village Hall on Saturday 11th November 2017 to appraise parishioners of the progress and to gather valuable feedback on the direction the Plan was taking. The consultation event was publicised via Village Life, as well as with posters and banners throughout the parish. Offers of transport for those with restricted mobility were given, and the display materials at the event were also made available on the parish council website after the event for those unable to attend with an invitation to respond by the 28th November 2017. To focus engagement, two scheduled Q&A sessions were advertised, which worked very well to maximise numbers.
- 3.14 Attendees were invited to comment on the draft vision and objectives, and to express their views on various policy options. Of particular interest was the assessment by the Housing Group of potential housing sites in the parish. This was focused mainly on sites previously evaluated by East Herts Council in the formulation of the District Plan but included other sites which had been proposed by local landowners. There was also considerable interest in the local environment, and many suggestions were made for the protection of open spaces, public viewpoints, and assets of community value.
- 3.15 A combination of feedback forms, post-it notes and sticky dots were used to gather feedback, which was all then transcribed and fed back to the sub groups. A report of the event in the following Village Life gave an excellent "third party" view on the event and served to help keep parishioners informed and updated. See [Appendix 4] for the materials displayed at the event, [Appendix 4a] for photos taken at the event and of the materials on display showing feedback gathering, [Appendix 4b] for the transcribed feedback, [Appendix 4c] and for feedback on Housing Allocations.
- 3.16 The feedback gathered at this event was used to amend the developing policies, housing site allocations and green space designations. The work was largely completed by March 2018, but this coincided with the consultation on the East Herts District Plan Main Modifications.

3.17 In view of the uncertainty surrounding the Main Modifications and the issue of the final report by the Examination Inspector, Thundridge Parish Council resolved to postpone consultation on the Neighbourhood Plan policies. In early April, two special meetings were arranged between members of the Advisory Committee and the parish council. At these meetings, there was a presentation of the emerging draft polices, and a detailed discussion of the wording. Following these sessions, further work was done, particularly on the housing and environment topic areas, to complete the policies for public consultation.

Consultation Event 15th July 2018

- 3.18 The next public event, held at High Cross Village Hall on Sunday 15th July 2018, was a consultation on the draft policies; local green space designations and housing site allocations; and protected views. Details of the draft objectives and policies were displayed for public viewing and comment. A short survey form was also issued at the event and made available on the website. To ensure maximum engagement, a flier was printed, and hand delivered to every household in the parish. An excellent turnout was again recorded, with more than 80 visitors to the event. Feedback was gathered, reviewed and again fed back into the draft policies.
- 3.19 See [Appendix 5] for the materials displayed at the event, [Appendix 5a] for photos taken at the event and of the materials on display showing feedback gathering and [Appendix 5b] for the transcribed feedback.

4 Engagement with other Stakeholders

- 4.1 A selection of TNPSG members arranged to visit Puller Memorial School and ran some successful workshops with the pupils gaining valuable insights into what the younger generation would like to see in the future of the parish.
- 4.2 The evidence base for the Plan comprises all outputs from the engagement process outlined above plus:

The evidence base for East Herts District Plan

Hertfordshire County Council

NOMIS: 2011 Census Statistics

Herts and Middlesex Wildlife Trust/ Hertfordshire Biological Records Centre

The Environment Agency

Historic England

Natural England

Local Businesses.

5 Pre-submission Consultation

- 5.1 The Neighbourhood Plan Pre-submission Consultation ran from 11th February 2019 until midnight on 5th April 2019. A summary document was produced and distributed to every household in the Neighbourhood Plan Area. This document contained the response form and instructions on how to respond see [Appendix 6]. The closing date on the published document was 31st March 2019 but this date was publicly advertised as being extended until 5th April to take account of a small delay in distribution of the summary.
- 5.2 Notification of the consultation was sent to a wide selection of consultees and stakeholders. See [Appendix 7] for letter providing the notification and the spreadsheet of consultees.
- 5.3 A spreadsheet containing consultation replies and the action taken in response to the replies by the TNPSG and ratified by Thundridge Parish Council and led to a number of amendments to the Pre-submission Draft Thundridge Neighbourhood Plan see [Appendix 8].
- 5.4 A submission draft of the Thundridge Neighbourhood Plan was produced and approved by Thundridge Parish Council on Monday 3^{rd} June 2019 see an extract of the minutes of the meeting [Appendix 9].

6 APPENDICES

Appendix 1: Village Life Articles

Appendix 2: Publicity

Appendix 3: The Survey

Appendix 3a: Workshop slides May 2017

Appendix 4: Consultation Event November 2017 Display Material

Appendix 4a: Consultation Event November 2017 Photos and Evidence

Appendix 4b: Consultation Event November 2017 Comments and Feedback (Except

Housing)

Appendix 4c: Consultation Event November 2017 Comments and Feedback (Housing)

Appendix 5: Consultation Event July 2018 Display Material

Appendix 5a: Consultation Event July 2018 Photos

Appendix 5b: Consultation Event July 2018 Feedback

Appendix 6: Pre-submission Summary Document

Appendix 7: Notification of Pre-submission Consultation and Consultees spreadsheet

Appendix 8: Spreadsheet of Pre-submission Consultation Replies

Appendix 9: Extract of Thundridge Parish Council Minutes of Monday 3rd June 2019

January 2017 Appendix 1

Village

January 2017 issue 50p



In this issue: Introducing the new magazine The Neighbourhood Plan **New contributors**

A local magazine for the villagers of Cold Christmas, Colliers End Downfield, High Cross, Standon Green End, Thundridge and Wadesmill.

January 2017

Neighbourhood Plan

Have your say about the future of the Parish

- What do you think about where you live? Why did you choose to live in the Parish?
- What do you think are its unique characteristics? What do you think needs improving and what needs changing? Do we need more housing? Where should it be built?
- What is the future for our village shops?

The answers to these types of questions will help us to develop the Thundridge Parish Neighbourhood Plan. The plan will enable us to shape the development and growth of our villages - Thundridge, Wadesmill and High Cross and surrounding hamlets - and have a say about where new homes, shops and offices are built, as well as what those buildings will look like and what infrastructure is needed to support this. The plan will protect our view of what we want the Parish to look like in the future.

The Thundridge Parish Advisory Group, made up of local volunteers is working with the Parish Council to research and develop the plan. Sub groups have been set up covering topics such as housing, facilities and services, the environment and infrastructure.

Members of the advisory group, along with parish councillors, will be on hand to talk about the plan at two **open events in February**.

They will take place in **High Cross Village Hall on Wednesday 22nd February at 7-8.30pm** and **Thundridge Village Hall on Saturday 25th February at 10-11.30am**.

At these events you'll have a chance to ask questions and look at some of the research the group has carried out to date. You can also give us your views and thoughts about what you think is important in the Parish and how you think it should look in the future.

One important way we'll carry out research is through a **survey** where we will be asking you for your thoughts. The analysis we get from this will feed directly into our plan. The survey will be available at the open events in **February** and also from **22nd February** on the Thundridge Parish Neighbourhood Plan website, which can be found at **www.tpndp.org**. We will have printed copies available for those of you who do not have internet access which you can either fill in at the events, or if you would like a printed copy sent to you, please call **07376 866 348** and leave your name, address and telephone number and we will arrange this. Watch out for posters around the Parish advertising the open events and the survey.

You can also keep up to date with how the plan is developing and find out about events and activities on our dedicated **Facebook page**: www.facebook.com/tpndp/



Photo captions:

Countryside: We are looking at the environment and wildlife in our villages.

Thundridge Village Stores: Will we need more village shops in the future? Thundridge Village Stores is looking to become a community-run shop.

High Cross pub: We have been looking at the facilities, services and businesses in the parish.

Ermine Street, Thundridge: A number of the houses in the Parish are listed buildings.

January 2017

Neighbourhood Plan

What have we been discussing?

The Housing sub-group's discussions have included:

- Land allocation
- Design, style, layout & density of housing needs
- The current extent of the green belt
- The size, design, sustainability and location of developments; housing requirements and the adjustment of village boundaries.



The Facilities, Services & Highways sub-group's discussions have included:

- Gathering details of the facilities and services in the Parish
- The current road system and future needs
- Village shops and how they will be run
- Facilities for the under 5s and over 65s
- The village halls and if they will meet future needs.

The Environment sub group's discussions have included:

- The natural environment and wildlife what are its unique characteristics and how could it be protected?
- Green spaces
- Renewable energy options available such as biomass, solar, waste solutions, wind
- Listed buildings and heritage
- The community community projects such as supper clubs, community shops.



Useful Contact details

Thundridge Parish Neighbourhood Plan website: www.tpndp.org

Thundridge Parish Neighbourhood Plan Facebook Page: www.facebook.com/tpndp

For a printed copy of the survey (available from 22nd February): Tel: 07376 866348

Open days: High Cross Village Hall, Wednesday 22nd February at 7-8.30pm

Thundridge Village Hall, Saturday 25th February at 10-11.30am

February 2017 Neighbourhood Plan

Neighbourhood plan update: we need your support

The Thundridge Parish Neighbourhood Plan gives you the opportunity to shape and protect Thundridge Parish for the next fifteen years. We need your help and support to develop this important document.

If you want to find out how the Thundridge Parish Neighbourhood Plan is progressing, then come along to our open events in February.

The events will take place at:

High Cross Village Hall on Wednesday 22nd February at 7 pm to 8.30 pm

and:

Thundridge Village Hall on Saturday 25th February at 10 am to 11.30 am.

Neighbourhood plans enable communities to shape the future development and growth of their area and to have a say in where new homes, shops and offices are built - as well as what those new buildings should look like and what infrastructure should be provided. They can also be used to protect important green spaces, vistas and views.

Members of the Thundridge Parish Advisory Group and Thundridge Parish Councillors will attend the open events and you will have the chance to ask questions about the work carried out to date.

Part of the way we are gathering views for the Neighbourhood Plan is through a survey which will now be launched shortly after the open events. We will deliver a printed copy to every household in the parish. You can choose to fill in the printed version or to complete it online when the survey link is uploaded to the Thundridge Parish Neighbourhood Plan website (see contact details below).

We look forward to seeing many of you at the open events - your views and comments are vitally important for the future of the Parish.

Useful Contact details

Thundridge Parish Neighbourhood Plan website: www.tpndp.org

Thundridge Parish Neighbourhood Plan Facebook Page: www.facebook.com/tpndp

Email: info@tpndp.org

Open days: High Cross Village Hall, Wednesday 22nd February at 7 pm to 8.30 pm

Thundridge Village Hall, Saturday 25th February at 10 am to 11.30 am

The planning application is for 21 new homes to include eight 'affordable'. The grass in the field may have significant biodivesity value which would be lost if the and was developed. North Drive is a narrow un-adopted was plans show read improvements to North Drive up to the access site. Further documentation refers to improvements along the full length of North Drive, up to the entrance to Home Farm.



Both the Parish Council and East Herts District Council think that this green field has an important role in maintaining the character of the village.

[Photo: One of the Red Kites frequently seen soaring over Glebe Field.]

The Parish Council encourages you to look at the details of the planning application either at the Council Offices in Hertford or by going to the

EHDC planning portal: https://publicaccess.eastherts.gov.uk/online-applications/

If you wish to register your support, or to object, to this planning application, the consultation is open until 8th March 2017. Individual comments are an important consideration for planning officers and members of East Herts Council when they make their planning application decisions. If you need help with making your comments please contact one of your Parish Councillors.

Neighbourhood Plan survey - your chance to have your say

Don't forget to complete your neighbourhood plan survey and have you say about the future of the Parish. The deadline is 31st March.

The surveys can be returned to the collection point outside Thundridge Village Stores or outside the Jet Garage, High Cross. You can also complete the survey online at www.tpndp.org/survey. If you are unable to return it to one of these locations, please call the Neighbourhood Plan Group on 07376 8663 448.

Updates on the Neighbourhood Plan can be found at www.tpndp.org.

Latest news about what is happening in the Parish can be found on the Parish Council website: www.thundridgeparishcouncil.org.uk.

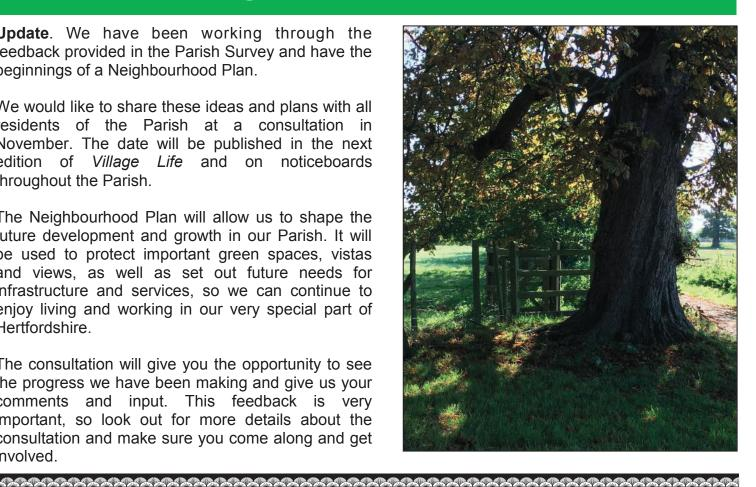
Nagtober 2017

Update. We have been working through the feedback provided in the Parish Survey and have the beginnings of a Neighbourhood Plan.

We would like to share these ideas and plans with all residents of the Parish at a consultation in November. The date will be published in the next edition of Village Life and on noticeboards throughout the Parish.

The Neighbourhood Plan will allow us to shape the future development and growth in our Parish. It will be used to protect important green spaces, vistas and views, as well as set out future needs for infrastructure and services, so we can continue to enjoy living and working in our very special part of Hertfordshire.

The consultation will give you the opportunity to see the progress we have been making and give us your comments and input. This feedback is very important, so look out for more details about the consultation and make sure you come along and get involved.



St. Johns High Cross Church

SOUP LUNCH Saturday 7th October in Church 12 noon Cost £5 includes Tea/Coffee In aid of Church Funds All welcome

COFFEE MORNING

Saturday 28th October

in Church

10.30am

Answers to October Puzzle Corner

Local and countryside quiz:

1663 1

Barley, to the maltings in Ware 2

3 Larch

4 Pannage

Damsel flies (small dragonflies) 5

Insects: Locust, Weevil, Earwig, Hornet.

Villages: 1. Stocking Pelham

2. Gravesend (near Albury)

3. Hare Street

Quotation: swallows.

Children's Crossword:

1. Jay. 3. Pope. 5. Oval. 6. Aged. 8. Poke. 11. Rye. 12. Tank.15. Yeti. 16. Newt.17. Wine. Across

18. Sag.

1. Jeep. 2. York. 3. Planet. 4. End. 7. Even. 9. Ogre. 10. Ermíne. 13. Ants. 14. King. 15. Yew. Down

Noyember 2917

Neighbourhood Plan Consultation Meeting. Based on your responses from the neighbourhood plan survey, your Parish Council and their Neighbourhood Planning team would like to meet you to show you how things are progressing with the draft of the Neighbourhood Plan.

The plan covers areas such as future housing needs, environmental issues and the facilities within our parish.


We would like your views and feedback, so please join us for a cup of tea, cake and a friendly chat on **Saturday 11th November** at Thundridge Village Hall from **10.00am to 1.30pm**.

There will be short Q&A sessions at 10.30am and 12.30pm.

If you need help with transport to Thundridge Village Hall, please call 07376 866 348.

If you cannot attend the meeting, details of the contents of the consultation will be on the Parish Council website after the meeting.

Come and get involved with deciding how your parish could look in the future!





Regember 2917

Report by Village Life roving reporter. On Saturday, 11th November, Thundridge Village Hall hosted the Neighbourhood Plan Consultation Exhibition, which attracted a great deal of attention and was very well attended by more than 90 parishioners.

The display items were of a very high quality, setting out the various areas of interest and inviting comment by way of stick notes. Members of the Parish Council and volunteers were present to answer questions of which there was no shortage.

The purpose of the exhibition was to gain further opinion and comment from parishioners to supplement the survey delivered to households earlier this year to develop shared vision for all residents in the Parish on key issues for inclusion in the final draft. Among these were:

- Choose where new homes and other developments may be built
- Influence the type of development
- Identify and protect important local green spaces or other treasured assets.

Richard Hallman, chair of the Neighbourhood Plan Committee, gave a short speech of welcome and answered the frequently-asked question: "What is a Neighbourhood Plan?" He described this simply as a mechanism whereby the plan reflected the desires and attitudes of local residents, and which, once approved, will have legal force in setting out what development is acceptable in the Parish and for what reasons. Mr Hallman went on to warn that the plan was "not a magic bullet to keep all change at bay".

The intention of the Plan is set out in the vision statement, which has been written based on feedback given in the survey.

"The aim of the Thundridge Neighbourhood Plan will be to guide the future development and evolution of the villages and hamlets of our rural Parish over the next 15 years and retain its separation from the town of Ware. It will conserve the traditional and tranquil character of the Parish, and be inspirational in planning its future and so ensuring an attractive, safe, sociable and sustainable community in which to live and work."

It is clear that the volunteers have done a sterling job in putting together a plan on behalf of the community without which planners would not be obliged to take notice of local opinion. *Village Life* proposes a vote of thanks for their efforts on our behalf.

Once it has been drafted the updated plan will be available for comment in the New Year.



A message from the Neighbourhood Plan Committee. The Neighbourhood Plan Committee would like to thank all who came along to the Neighbourhood Plan Consultation Exhibition in November. We gathered plenty of comments, fresh ideas and feedback that will be used to continue the process of forming the Plan. It was encouraging to receive so many positive comments about the progress we have made so far. Look out for announcements of future events and updates on the Plan.

Those who were unable to attend the consultation event can view the displays that were presented by visiting www.tpndp.org/consultation.

Thundridge Parish Council Neighbourhood Plan Committee.

March 2018

Red Kite Admirer writes: What a brilliant idea to be able to have a grumble without attaching a name.

I do agree about the NHS car parking fees - enough stress in hospital visiting or delivering a patient without having to pay such a lot!

Can I add a grumble about the Thundridge locality? Some of the beautiful narrow country lanes near Thundridge have precipitous edges concealed by trees and blind bends only wide enough for one car. Barwick Ford from Much Hadham springs to mind, and Cold Christmas Lane from Sawtrees Farm towards the Sow and Pigs in Thundridge.

How can we persuade speeding car drivers to use their imagination about tailgating cars going at a cautious and sensible speed? Any ideas?



Bald Eagle writes: Good stuff, Red Kite. A whinge does us all good.

Re NHS parking. Fortunately, the NHS medical service is free at the point of use. Clearly car parks take up valuable space and need to be maintained, so they do cost money. People who go to hospital and have a cup of tea and a cake whilst there, don't

expect that to be free. Why should car parking be different? Surely it is fairer if their costs are paid for by the people that use them. However, I do agree that the example given of £3.80 for a few minutes is excessive. Some hospitals still have a system where you have to buy a parking ticket for a number of hours when you park. This can cause either drastic over-payment, or anxiety if the visit takes longer than expected. A fairer payment system is needed.

Public Respect. Shoes on seats in trains is very annoying. Also those that push past quite unnecessarily when boarding or leaving the train. The thing that concerns me most is that it once was safe to politely point out this lack of respect. I used to do this and often was supported by other passengers unknown to me. Quite often a polite apology followed. However, since I was attacked on two occasions in such circumstances, I have kept my thoughts to myself.

Traffic Chicanes. I would like to get the group that designed these traffic hazards to stand for a few hours in driving rain watching how they work in practice. I agree that it is unfortunately necessary to have a means to slow vehicles down when entering built-up areas. But surely creating situations where head-on collisions are more likely to occur makes no sense. The signage at the hazards further contribute to the problem. Strange little coloured arrows are unclear. A more straightforward 'Give Way' and 'Priority Over Oncoming Vehicles' would be far better. Better still, remove them all and replace them with speed humps.

Neighbourhood Plan

Public Consultation on 24th and 25th March 2018. Please come along to our next public consultation where we will be seeking your feedback on the drafts of many of the policies that will form the Neighbourhood Plan.

We will also be displaying details of potential development/housing sites and green spaces throughout the Parish. These have been selected based on your survey feedback, previous public consultations, extensive research and a series of evaluation criteria, but we want to know what the residents of the Parish think.

The consultations will be held at High Cross Village Hall on Saturday 24th March from 10.00am to 12.00pm and at Thundridge Village Hall on Sunday 25th March from 2.00pm to 4.00pm. We'll be serving refreshments, so please join us in helping to shape the future of your Parish.

April 2018



Following the excitement of the tree-planting, a small working group met on Saturday, 24th February to tackle the job of moving the scrap metal and other debris from the area behind the garage, making space for the new fencing. This will be our next major project. Other jobs were completed, including removing weeds and moving good compost into the relocated compost heap, as well as relocating the water butt

We were blessed with fine spring weather and the orchard was resplendent with snowdrops. Little did we know what was in store from "The Beast From The East" only days later. Lucky timing!

Please join us on the following dates, from 10.00am:

Saturday 14th April Wednesday 9th May

Come along and join us even if it's just for half an hour.

Orchard open afternoon: Saturday 12th May

2.00pm to 4.00pm - Tea and cakes

Meet the trustees and volunteers at the orchard

Jean's Orchard Ermine Street Thundridge

Email: theharrisfamily9@gmail.com Facebook: Jean's Orchard Thundridge Website: www.wadesmillcountryside

Neighbourhood Plan

We apologise that the Thundridge Neighbourhood Plan consultation meeting was cancelled last month.

We hope to hold this soon, so please look out for the banners in the parish advertising the event. Details will also be on the parish council website www.thundridgeparishcouncil.org.uk.

Neighbur 2018 Ian



Many of you will have noticed that the Public Consultation regarding progress on the Thundridge Parish Neighbourhood Plan was recently cancelled (from 24 and 25/03/2018). We would like to reassure you that the need for the plan remains as important as it has ever been, but some recent changes happening at East Hertfordshire District Council (EHDC) have caused us to slow down a little. This is primarily because the Neighbourhood Plan must be in full alignment with EHDC's District Plan and that plan is also evolving.

Two significant changes have been announced by EHDC in the last few weeks. Firstly, the District Council is now able to demonstrate that it now has a greater than five-year land supply identified for residential development. In fact it can now demonstrate a 6.2-year supply. While EHDC were not able to show at least a five-year land supply, developers were exploiting this as the council was forced into a position whereby it had to default to a generally positive view of any proposed

development and had fewer grounds available to refuse permission. Secondly, the EHDC District Plan has been officially examined and some modifications proposed. This brings the District Plan closer to full adoption and also introduces a number of changes that impact the levels of development required in villages such as High Cross which are outside the Green Belt.

The net impact has been that some of the information provided to the Neighbourhood Planning team at the beginning of the project has recently been revised. For example, when the Neighbourhood Plan was started, the guidance was that all group-2 villages had to plan for around a 10% expansion and, as a consequence, the final Neighbourhood Plan 'must' incorporate sufficient sites to meet this requirement. Saying "no more development in our villages" was not acceptable and a Neighbourhood Plan written in this way would have been rejected. That has now changed, with the villages no longer required to meet any specific pre-expansion target. This means that the Neighbourhood Plan can focus on ensuring that any developments that do take place can be tailored to suit the needs of the village (as determined in the initial data gathering stage).

More information on these topics will be made available when the Neighbourhood Plan Public Consultation is rescheduled in the near future. In the interim, other changes in the District Plan also mean that currently, there should not be development outside of the Village Boundaries.

The Neighbourhood Planning Team look forward to re-engaging with you shortly in order to complete this important project to shape the future development of our villages.

Downfield tweets

This is an update on our article last year regarding a planning application to develop the Hanbury Manor Green Keepers buildings and surrounding area. The application has received planning consent, despite serious objections by a number of Downfield Residents. However, the number of dwellings has been reduced from five to four and there are other conditions relating to landscaping and management of the building works. A critical condition is a traffic management plan relating to Poles Lane.

A number of years ago Hanbury Manor extended their building across the main drive by the use of a bridge. A by-product of this change is that a large number of coaches and delivery vehicles



now use Poles Lane. Added to this already existing nuisance will be the contractor's lorries and vehicles for the proposed new development. There is also a condition that work must commence within three years, so we will keep you posted on progress. Works are expected to commence in 2019.

Nature photographs

Photograph kindly sent in by Brian Roberts: Starling.



Neighbourhood Plan

Neighbourhood Plan Consultation Event. The Neighbourhood Plan reached another milestone

recently, when the public consultation on the Draft Policies, Local Green Spaces, Important Views, Assets of Community Value and Housing Allocation Sites took place in High Cross Village Hall. More than 80 parishioners attended the event, offering valuable feedback on the displayed materials. The documentation can also be viewed on the Parish Council website. While feedback was sought by 1st August, if you do have any further comments to make, please visit the website and get in touch as soon as possible.



An enormous thank you from the Neighbourhood Plan Group to all who attended the event, or who have subsequently submitted feedback.

What's next? Once the Group has processed the feedback from the above event, the next step is to write the draft Plan itself. This will then go out in the Autumn to all Parishioners for the Regulation 14 statutory six week consultation. It will be distributed in summary form to all Parishioners, with full copies available online and by post on request. Commenting on the Draft Plan will be your final opportunity to offer your feedback before we submit the Plan to East Herts Council, who will manage the final stage of consultation, the Examination of the Plan by an independent Examiner, the referendum and finally approve and adopt the Plan.

THUNDRIDGE

PARISH COUNCIL

THUNDRIDGE PARISH NEIGHBOURHOOD PLAN

Shaping the future of your Parish

Find out more and tell us what is important to you

Open Events

High Cross Village Hall
Wednesday 22nd Feb 7pm - 8:30pm
Thundridge Village Hall
Saturday 25th Feb 10am - 11:30am



NEIGHBOURHOOD PLAN CONSULTATION ALL WELCOME!

View our progress on the draft Neighbourhood Plan

Join us for a friendly chat over a cup of tea and a cake

Give us your feedback and have a say about the future of YOUR Parish!


Saturday 11th NOV 10am-1:30pm Thundridge Village Hall

A short presentation will be made at 10:30 and repeated at 12:30.









THUNDRIDGE PARISH NEIGHBOURHOOD PLAN

Shaping the future of your Parish

Public Consultation on

Draft Policies,

Local Green Spaces Designation
and Housing Site Allocations

Use this opportunity to give us your feedback before the final draft is published!

High Cross Village Hall Sunday 15th July 10:30-1pm

"The Thundridge Neighbourhood Plan will guide the future development and evolution of the villages and hamlets of our rural Parish over the next 15 years and retain its separation from the town of Ware.

It will conserve the traditional and tranquil character of the Parish, and be inspirational in planning its future and so ensuring an attractive, safe, sociable and sustainable community in which to live and work."

The Neighbourhood Plan will guide what sort of development occurs, as well as helping preserve local green spaces and improving Parish facilities.

Our draft policies, Local Green Space Designations and Housing Site Allocations are based on surveys, feedback and other evidence gathered over the past 18 months.

Use this last opportunity to give us your feedback in person before the final draft is published.

If you are unable to attend the meeting, the documents will be available on the Parish Council website from 16th July onwards - send feedback before 1st August 2018

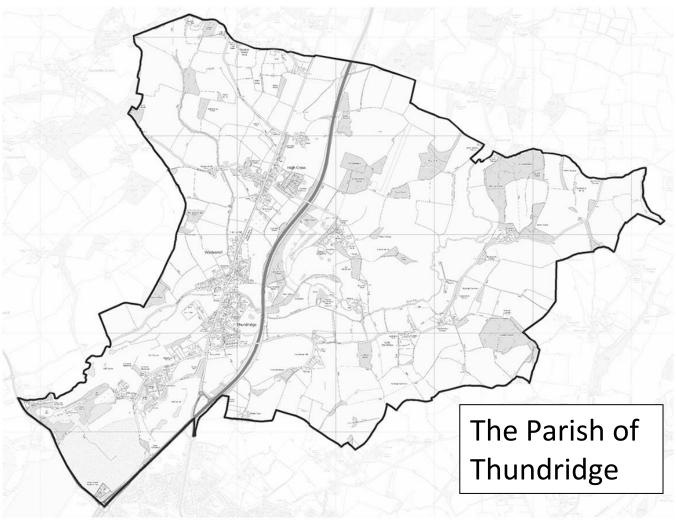
www.tpndp.org/consult-july2018

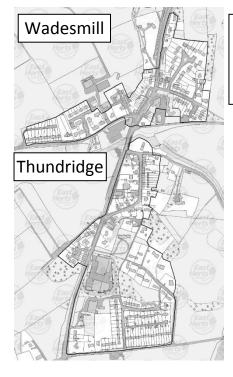




Thundridge Parish Neighbourhood Plan Residents' Survey Appendix 3

A chance to have a say about the future of your Parish





Village boundaries



Dear Resident

Your Parish Council is preparing a Neighbourhood Plan, which will guide the future evolution of Thundridge Parish - see the map on the front page for the area your Parish covers.

To help determine the overall direction of our plan, we want to understand what is important to you. We'd like to hear from as many residents as possible, so it is **very important** that you and your family take this opportunity to make your views known by filling in this survey. This way we can ensure that the voices of everyone who lives and works in the parish are considered. Please fill in one survey per household.

What is a Neighbourhood Plan?

A Neighbourhood Plan is a way for local people to influence the planning and development of the area in which they live and work. It lasts for 15 years and should:

- Develop a shared vision for the Parish
- Choose where new homes and other developments may be built
- Influence the type of development
- Identify and protect important local green spaces or other treasured assets.

Once approved, our plan will have legal force in setting out what development is acceptable in our Parish and for what reasons. Local authority planners will have to take notice of it. Without a Neighbourhood Plan, we will have little control over any development that takes place, and will receive less community funds from those developments.

Remember that High Cross has already had 57 dwellings built in the last 2 years - and there is a planning application on the horizon for another 21. The more influence we can exert, the more likely it is that we can have a say in the scope and design of future developments.

We can influence development, not stop it altogether

East Hertfordshire District Council has recently carried out a consultation exercise on the pre-submission version of its District Plan, with which the Neighbourhood Plan must comply.

The District Plan contains policies that categorise villages into groups 1, 2 and 3. If the District Plan is approved, Thundridge Parish will have two villages in Group 2. The policy allows limited infill housing development plus small-scale development for employment, leisure, recreation and community facilities. If the Parish prepares a Neighbourhood Plan, it may also identify development on the edge of the built up area.

The Plan will give us the opportunity to choose where that development should happen and what it should look like, in line with the needs, priorities and aspiration of the people who live here. It will also allow us to protect areas of the Parish, for example, special green spaces which we want to keep and improve.

What to do next?

If you want to have a say in what happens in your community, please take the time to complete this short survey. This can either be filled in here and returned to a collection box (located outside Thundridge Village Stores and the Jet Garage, High Cross) - or, even better, please go to www.tpndp.org/survey and complete it online. If you complete the survey online you can save it part way through if you don't manage to complete it in one sitting.

Please submit your completed survey by March 31st.

All information provided will be held securely and in accordance with the Data Protection Act.

Many thanks for your contribution.

Simon Rayner-Langmead, Chair, Neighbourhood Plan Advisory Committee

Russell Parkins, Chair, Thundridge Parish Council

ABOUT YOU

	ase provide us with the following at coverage we have achieved. Ple		•	•		•	
Age - please tick Gender		4	Jnder 16 I1-64 Wale		17-24 65 – 74 Female	25-4 75 +	
1.	the Parish (in years)?						
Α	BOUT YOUR HOUSEH	OLD					
2.	How many people who live in your household are in each of the following age categories?		Under 5 17-18		6-10		1-16
	Please put a number against each option.		41-64		65 – 74	7	75 +
3.	Is your current home (please tick one option)	S R P C	rivate rented ocial rented ent free rovided by En Other (please i enure)	. ,		Owned wit Owned Ou Shared Ow Prefer not	vnership
4.	What best describes the employment status of members of your household (age 16+)? Please put a number against each option.		Employed For Employed Poself-employed Poself-employed Poself-employed Poself-employed Retired Full time can be prefer not to	art Time ed rer o say		Unemployed or to Disabled or to Stay at home Full time hom Student (at ho	parent emaker
			Other (pleas	se state)			

A SHARED VISION FOR OUR PARISH

5.	Wh	at do you value mo	st about living in the	Parish?	? Tick any of th	ne following	that apply.	
		Open and green s	spaces			Friendly and	d safe environment	
		The rural characte	er of the Parish			The schools		
		Local wildlife and	habitats			The church	es and graveyards	
		Sense of commur	nity			Access to th	ne countryside	
		Access to London	and other major tov	wns and	cities	Transport li	nks	
	Is th	ere anything else? P	Please tell us below					
		, 0						
6.	Do	you wish to see mo	re homes built withi	in the Pa	rish?			
		Yes	No					
		•	and develop what d page of the survey s	-		•	ent should include? ries). Tick any that ap	ply.
		Building inside th	e village boundaries					
		Building outside v	village boundaries					
) =	O					
		Development in p	-					
8.		Development in p	orivate gardens you live, how would	you like	e it to be descri	ibed in 15 ye	ears time?	
8.	Ticl	Development in p	orivate gardens you live, how would	you like	e it to be descri Traditional	ibed in 15 ye	ears time? Historical	
8.	Tick	Development in purchase where	orivate gardens you live, how would	you like		ibed in 15 ye		
8.	Tick	Development in positions about where so that the five options. Accessible	private gardens you live, how would Friendly	you like	Traditional	ibed in 15 ye	Historical	

WORKING

9.		re is the main any of the foll				memb	ers of your ho	usehold?		
		At home					Cambridge			
		At a business	s in the Parish	า			London			
		Elsewhere in	East Hertfor	dshire			Elsewhere in	UK		
		Elsewhere in	n Hertfordshir	e			Overseas			
		Not applicab	ole							
10.	What	t would impro	ove your exp	erience of	working in	the Pa	arish? Tick any	of the follow	ing that ap	ply.
						N	leeded	Helpful	Not ir	nportant
	Impro	oved mobile r	eception						1	
	Impro	oved landline	quality							
	Faste	er broadband							(
	Bette	er or more free	quent transp	ort links					1	
	Servi	ced offices								
	Netw	orking groups	S							
	Is the	ere anything e	else? Please to	ell us belov	v					
11.					-		the following t ate whether y			cilities in the
			Yes No V	Vould use					Yes No	Would use
	Shop	S			Financial &	Profe	ssional service	S		
	Resta	aurant / café			Warehouse	e/ fact	ory			
	Office	es			Domestic a	ınd ga	rdening service	es es		
	Taxi s	service			Childcare f	or bak	ies, toddlers &	preschoolers		
	Place	s of worship			Farming ar	ıd agri	cultural			
					Tourism					
	Are t	here any othe	er business ty	pes you w	ould suppor	t in th	e Parish? Pleas	se tell us belov	w	

12.	Whic	h of the following busines	s locations would	l you l	like to see kept for commercial use? Tick all that ap	ply.
		Home Farm			Hanbury Manor	
		Barwick Manor Farm			The Anchor	
		Marshall's Farm			The Feathers	
		Rennesley Farm			The Sow and Pigs	
		Sawtrees Farm			The White Horse	
		Sutes Farm			Thundridge Village Stores	
		Oakley Coachbuilders			Jet Petrol Station	
		Rennesley Works			Thundridge Business Park	
		Max Wright			Ermine Point Business Park	
		Biffa Landfill			The Yard (Builders Yard, Cambridge Rd, High Cross)	
_	Pleas	e list any additional sites y	ou think that shou	uld be	e retained for commercial use	
FΔ	\CII	ITIES				
	CIL	TITLS				
13.	-	ou visit or use any of these any of the following that a		s?		
		,		:	Church Madago placing fields	
		Thundridge Village hall	Thundri	_		
		High Cross Village hall	High Cr			
	\cup	Thundridge Allotments	Inundri	idge C	Cricket and Football ground	
14.	-	ou use any of these busin any of the following that a		h?		
		Shops	Petrol station		Pubs Hotels / B&Bs	
15.		here any other facilities young that a		ey we	ere available in the Parish?	
	$\overline{}$		Electric car Charging points		Local recycling Public telephone point box	
	Are t	here any other facilities yo	u would use if the	y wer	re available? Please tell us below	
1						
l						

16.		ing about our gree e 1 is the most imp	-	-		-	portance of e	ach the fol	lowing to you	ı (1-5),
						1	2	3	4	5
	Public	rights of way								
	Green	spaces								
	Green	spaces between e	xisting d	evelopments						
	Count	ryside								
	Cycle	routes and lanes								
	Wildli	fe								
	Rivers	i								
17.	How	would you rate ead	ch of the	following wh	nere you	live?				
			Good	Acceptable	Poor			Goo	od Acceptab	le Poor
	Broad	band speed				Paven	nents			
	Broad	band reliability				Road	condition			
	Electr	icity reliability				Surfac	ce water drair	nage		
	Gas av	vailability				Sewei	rage systems			
	Mobil	e reception				Wate	r supply			
	Air qu	ality								
	Do yo	ou have any commo	ents on t	he above? Ple	ease tell	us belov	v			
18.		ney was available to		in infrastruc	ture whe	re shou	ıld it be spent	?		
		Sewerage systems	S			Roa	ads			
		Surface water dra	inage			Cyc	cle routes			
		Water supply				Imp	provement to	village hall	S	
		Electricity				Cor	mmunity ener	gy projects	5	
		Gas				Spo	orts facilities			
		Mobile phone rec	eption			Rec	creational area	as		
		Broadband				Allo	otments			
		Pavements								

19. In	9. In which location is your doctors surgery? Please tick all that apply for your household									
	Puckeridge Wai	·e								
	Hertford Oth	er (ple	ease state)							
20. Do	20. Do you get an appointment when you need it?									
	Yes No - select reason	,	Waiting time too long Treatment not available							
HER	ITAGE AND ENVIRONM	1EN	Т							
	21. Which of these Parish "landmarks" (places or buildings) do you think contribute to the character and identity of the Parish and should be protected? Tick any of the following that apply.									
	Cold Christmas Hamlet		Clarkson Memorial, Wadesmill							
	Westmill Hamlet		Lunardi Balloon Stone, Standon Green End							
	Ermine Street, Thundridge		Memorial to and grave of Arthur Martin-Leake, double VC							
	High Road, High Cross		Thundridge Old Church							
	Thundridge Football field		Toll Gate, Wadesmill							
	Thundridge Cricket Pitch		The Pit, Woodland Road, Thundridge							
	Thundridge Allotments		The River Rib							
	Glebe Field, High Cross		The Bourne							
	Bridge in Wadesmill		Public rights of way, including the Hertfordshire Way							
	Youngsbury Park		Rennesley Castle, Wadesmill							
	Telephone boxes									
Δτα	a there any other areas in the Parish	that v	ou think should be preserved? Please tell us below							
	there any other areas in the ransin	THAT Y	ou think should be preserved: Flease tell us below							

22.	The fo	ollowing is a list of importa	int views	s within t	he Parish. Tick	the 3 mo	st important t	o you.		
		Fabdens ford (view down	from Ho	me Farm	down towards	the ford	in the Rib valle	ey)		
		Views along the Rib Valley between Barwick Ford and Thundridge Old Church								
		View from North Drive, H	igh Cross	over Gle	ebe Field towar	ds the Ch	urch and Recto	ory		
		Views around Youngsbury	/							
		The view South from Thu	ndridge (Old Churc	ch					
		The view from Cold Christ	:mas Lan	e back to	wards Thundri	dge Old C	hurch and You	ngsbury		
		The view from Cold Christ	:mas Lan	e toward	s Ware					
		The bridleway off the B15	8 betwe	en Ancho	or Lane Cottage	s and Del	lfield			
		View from the top at Ren	nesley W	ood look	ing down Anch	or Lane a	nd the Rib Vall	ey		
	Are th	nere other views that you f	eel contr	ibute to	the character a	nd identi	ty of the parish	1?		
				_						
23.		mportant on a scale of 1-5 views to the quality of yo	=	1 is very	important and	l 5 is not	important) is t	he preserv	ation of	
					1	2	3	4	5	
	Impor	tance of the preservation of	of views							
24.	Have	you ever been affected by	any of t	he follov	ving? Tick any	of the foll	owing that ap	ply.		
		Sewage problems	Floodin	g \square	Landfill odou	r 🔲	Noise	Light po	llution	
25.		do you dislike most about ny of the following that ap	_	the Pari	sh?					
		Lack of car parking		Litter			Fly tipping			
		Volume of traffic		Dog fou	lling		Car crime			
		Speed of traffic		Anti soc	cial behaviour		Lack of affor	dable hous	ing	
		Lack of transport links		Vandali	sm		Noise			
	Are there any other things you dislike about living in the parish?									
									,	

26.	Would you support any of the follow	ing renew	able en	ergy schemes	in the Par	ish?		
					Large	scale	Small s dom	
					Yes	No	Yes	No
	Solar							
	Wind							
	Recycling							
	Energy from waste (energy from incine	erating no	n-recyc	lable waste)				
	Hydro-electric (energy from the move	ment of w	/ater)					
	Biomass (energy from incinerating org	ganic matt	er - e.g.	woodchips)				
	Heat source pumps (energy by extract environment)	ing heat f	rom the					
SC	CHOOLS							
27.	How many children in your househole			•	-	_	-	
		Cur	rently	Within th	ne next 5 y	/ears	Previo	ylsı
	Thundridge C of E Primary School							
	Puller Memorial VA Primary School							
	Highfield Nursery							
28.	If you have had a child educated in th	ne area in	the last	10 years how	was your	experienc	e?	
		Exc	ellent	Д	verage		Poo	r
	Thundridge C of E Primary School							
	Puller Memorial Primary School							
	Highfield Nursery	(
29.	Please tick any of the statements below	ow with v	vhich yo	u agree				
	The schools in the Parish need	more inve	stment					
	The schools in the Parish are to	o small						
	There are too many schools in t	the Parish						
	There are too few schools in the	e Parish						
	No opinion/not interested							
30.	Do you see the need for other educat	tional faci	lities in	the Parish ove	r the next	15 years?	•	
		Yes	No				Yes	No
	Pre-school			Secondary				
	Primary			Sixth Form				

HIGHWAYS, TRANSPORT & PARKING

31.	31. Which forms of transport does your household use regularly? Tick all that apply.									
		Commuting L	.eisure				Commuting	Leisure		
	Car				Walking					
	Bus				Motorbike					
	Train				Mobility vehi	icles				
	Bicycle	e			Taxi					
32.	What	forms of public transport	: would y	ou like to use mor	e?					
			Yes	No						
	Bus									
	Train									
33.	Please	e state what it is that prev	ents you	from using public	transport - tic	k all that	apply.			
		Not frequent enough		Not early enough		Unrelia	ble			
		Lack of weekend service		Not late enough		Тоо ехр	ensive			
34.	If you	catch the train, which sta	tion(s) d	o you generally us	e?					
		Ware		Watton at Stone		Hertfor	d East			
		Broxbourne		Stevenage		Hertfor	d North			
		Harlow		Bishops Stortford		St Marg	garets			
		Other (please state)								
35.	How	do you travel to the statio	n?							
		Private Car		Bus		Walk				
		Shared Car		Cycle		Taxi				
		Other								
36.		many vehicles does your h e enter a number against (d currently have ar	nd which are r	egularly p	arked at your p	oroperty?		
			Cars	Motorbikes	Vans L	orries	Motorhomes/	caravans		
	On pro	operty (drive, garaged etc)								
	On str	eet								

you feel that parking restric	tions and/or	a cark par	k is required in that lo	ocation.		
	Yes	No	Parking restrictions re	equired?	Car park require	d?
Thundridge: Ermine Street						
Thundridge: Village Hall						
Thundridge: Business Park						
Thundridge: St Mary's Church	h					
Thundridge: The School						
High Cross: North Drive						
High Cross: Village Hall						
High Cross: St John's Church						
High Cross: The School						
38. Are you affected by any of t times of day when these iss				se tick any	that apply. Are th	ere any
	Yes	No	AM	PM	Evening	
Road noise						
Traffic congestion						
Speeding						
Inconsiderate parking						
39. Rate your concern about the	e following ro	oad safety	issues from 1-5 (1 ve	ry concernin	g, 5 not concerne	d).
	Pedestria	ın/wheelch	nair	Cycle		
	1 2	3 4	5 1	2 3	4 5	
Speed of cars						
Lack of pavement						
Poor lighting						
Potholes						
Inconsiderate parking						
If you are concerned about any c	of the issues a	above pleas	se give more informat	tion		_

37. Do you regularly experience parking or access issues in these locations in the Parish? Please also indicate if

HOUSING

It is inevitable that some new housing will have to be built in the Parish in the future. We need to ensure that the housing is suitable for the Parish and meets the needs of our area. It will also help us identify the facilities and services that need to be put in place to meet the demands that any new housing will make upon our community.

40. Which of the following types of housing development do you feel would be acceptable in the Parish?


	<i>5</i>	•		•	
		Within Village Boundaries	On Edge of Village Boundaries	Outside Village Boundaries	Not Acceptable
	Infill on brownfield sites				
	Infill on greenfield sites				
	Infill in gardens of existing properties				
	Demolition of existing housing for development				
	Small - up to 6 plots on undeveloped land				
	Medium - 7- 20 plots on undeveloped land				
	Large - over 20 plots on undeveloped land				
	Development within the greenbelt				
	Demolition of existing business premises for housing				
41.	What tenure of new homes do you think are needed	l in the Parish	? Indicate idea	l percentage o	of each.
	Open market sale				
	Social housing (via housing association) - rented				
	Social housing (via housing association) - shared owner	ership			
	Private rent				
	Other				
					100%
42.	Would new homes encourage members of your fam	ily to stay in o	r return to the	Parish?	
	Yes No				

43.	3. If suitable properties were available in the Parish would you be interested in moving into a property that provided any of the following options? If so, please indicate approximate timescales.						
		Next 5 years	5 - 10 years	10 - 15 years	No		
	Upsizing						
	Downsizing						
	Same size but different style						
	Accommodating care/support needs (bungalow/annexe etc)						
	Closer to public transport						
	Need to change tenure (e.g. from renter to owner)						
	Current property meets existing and future needs and are therefore happy to remain here	re 🗍					
44.	Which types and sizes of property do you think are needed in the were built? Please tick all that apply.	e Parish, or yo	ou would	like to mov	e to, if they		
	1 bed	2 bed	3 bed	4 bed	5 bed		
	Flat						
	Maisonette						
	Terraced Housing						
	Semi Detached Housing						
	Detached Housing						
	Mews Style Housing						
	Bungalows						
	Other (please specify)						
45.	Please tick the ideal minimum size of private garden that you thi	nk should be	provided	in new dev	elopments.		
	Minimum garden size is unimportant No g	garden					
	Smaller than the size of buildings on a plot Sam	ne size as buil	dings on a	plot			
	Twice the size of buildings on a plot Three	ee times size	of building	gs on a plot			
	Four times or larger than size of buildings on a plot						
	_						

46.	Please indicate whether you agree, disagree or have no opinion as to whether developers should ensure their designs for residential property meet the following criteria.						
			Agree Strongly	Agree	No opinion	Disagree	Disagree strongly
	•	mpathy with existing housing stock in close vicinity velopment					
	In syr	mpathy with range of existing housing stock in the es					
	Matc	h style of properties in conservation areas					
	Mode	ern/contemporary style					
	All pr	operties in development of uniform/similar style					
	Built	to high energy efficiency					
	Incor	porating renewable energy					
	Gated	d developments					
	Othe	r (please specify)					
47.		se indicate your top 5 of the following features whi lopments to include. Tick 5 options.	ich are the	most imp	oortant for ne	ew housing	3
		Low running costs e.g. maintenance, bills etc		How the	e properties l	ook extern	ally
		Garage suitable for a modern size car		Size of r	eception roo	ms	
		Maintaining existing views and sight lines for existing residents	ing	Size of b	oedrooms		
		Incorporation of features to add character (e.g. cladding, brick details etc)		Number	of bedrooms	S	
		Use of more sustainable building materials and construction techniques		Number	of storeys		
		Provides some form of renewable energy (e.g. solar power/heating etc)	ar 📗	Size of g	garden		
		Sufficient off road parking spaces		Visitor p	arking		
48.		following relate to the type of parking provision de ict Council stipulates the number of spaces that sherty.					
					Yes	No	Don't know
	Shoul	ld garages be included within parking space allocati	ons?				
	Is con	nmunal parking preferable to private off-street parl	king?				
		ld allocated parking be designed so cars can be parked the other within the plot boundary?	ked one				
		ld allocated parking be designed so cars can be park n the plot boundary?	ked next to	each oth	er 📗		
	Post	development, should garages be retained and preve	ented from	conversion	on 🔲		
	Is on-	street parking acceptable within new development	s?				
	Shoul	ld communal visitor parking be included within new	developm	ents?	$\overline{\Box}$		$\overline{\bigcap}$

49.	-	-	which you would consider/like to put forward for potential development? There will be elopment to take place.
	Yes	No	If yes, please fill in the contact details at the end of this survey.
50.	-	• • •	ned you with a view to developing land that you own? Please note this question is gnored if you prefer.
	Yes	(No No
51.	Are there	any sites in	the Parish that you think should be developed?
	Yes	No	If yes, please detail the sites you think are suitable and the size/type of development
52.		-	the Parish that you think should be protected from development (other than those listed the Heritage and Environment section)?
	Yes	No	If yes, please tell us which sites and why they should be protected.

GENERAL COMMENTS



Thank you for taking the time to complete the survey.

For validation purposes only, please ensure you also fill in your postcode overleaf.

There are collection boxes for the completed surveys outside Thundridge Village Stores and at the Jet Garage, High Cross.

If you are unable to return it to one of these locations, please call the Neighbourhood Plan group on 07376 866348 to arrange collection.

Surveys must be returned by Friday 31st March 2017.

DATA VALIDATION							
For validation purpostcode below.	rposes only (to ensure that all responses are from within the Parish), please enter your						
Postcode							
LAND DEVE	LOPMENT CONTACT INFORMATION						
•	Yes" to question 49 ("Do you own any land which you would consider/like to put forward for ment?") and wish to discuss this further, please provide your contact details so that you can be dence						
Name							
Tel no							
Email address							
OPTIONAL I	NFORMATION						
of your details as y	be kept informed by email about the Neighbourhood Plan as it progresses, please fill in as many rou wish below. Your details will not be shared with any third party, and will only be used to keep the heighbourhood Plan.						
Name							
Email address							
Alternatively, you	u will find Neighbourhood Plan updates at www.tpndp.org.						
	about what is happening in the Parish can be found in the Parish magazine, Village Life, as rish Council website - www.thundridgeparishcouncil.org.uk.						

* This page will be removed from the survey and kept separate in a secure manner.

DON'T FORGET

- Your voice counts, so please fill in the survey one per household
- Surveys can be returned to the collection boxes located
 - Outside Thundridge Village Stores
 - Outside the Jet Garage, High Cross
- You can complete the survey online at www.tpndp.org/survey
- Deadline for completion is Friday 31st March 2017
- Updates on the Neighbourhood Plan can be found at www.tpndp.org and www.facebook.com/tpndp
- Latest news about what is happening in the Parish can be found in the Parish magazine, Village Life, as well as on the Parish Council website - www.thundridgeparishcouncil.org.uk


Thank you for your participation

Appendix 3a

THUNDRIDGE PARISH NEIGHBOURHOOD PLAN

Workshop 15 May 2017





	Agenda	
19:30	Introduction	Jacqueline/Jed
	A short briefing on the results of the survey Initial thoughts on a Vision	
19:45	Facilities, Economy and Transport workshop	Jacqueline/Jed + All
20:15	Housing Group workshop	Jed + group
20:15	Environment Group workshop	Jacqueline + group
21:00	Feedback from each workshop	All
	This will include the suggestions from each group on a set of Objectives & ideas for a Vision	
21:15	Action points for each group including: ★ Collection of evidence ★ Gaps in Evidence	
	★ Recording of meetings ★ Involving others	Jacqueline/Jed
21:30	Close	

Results of the Survey

- Excellent response rate (32.5%)
- Poor representation of under 24 year olds (1 person)
- Some good information for forming objectives
- General agreement that large development sites would not be acceptable
- Interesting differences between High Cross & Thundridge/Wadesmill
- No development in the Green Belt
- Etc...

Parts of the survey most relevant to your work area

GROUP	SURVEY ANSWERS
Housing	4, 6 & 7, 40-51
Environment	16, 21-25, 52 & 53
Services	9-19, 27-38
All	5 & 8

Thoughts on a Vision

What you value most about living in the parish & how you would like your Parish to be described in 2033 :

- Access to the countryside
- Open and green spaces
- Rural character of the parish
- Friendly and safe environment

Rural Safe Friendly Tranquil

What should a Vision look like?

Concise and locally distinctive Aspirational but achievable

1. Aspirational

Our vision is to conserve Birdham as a beautiful harbour-side parish with a close, supportive community at its heart, promote a sustainable thriving economy with a robust infrastructure and maintain the AONB and character of the harbour, canal and its rural and agricultural surroundings

2. Concise

Thame must maintain its character as a real market town

Ideas for Objectives - Environment

- Promoting renewable energy for new and existing properties
- Preserving the existing character of the built environment
- Maintaining the important views and access to the countryside for future generations
- Developing and encouraging the use of community recreation for all ages
- Conservation and appreciation of the Parish flor and fauna

Ideas for Objectives – Facilities/Economy/Transport

- Mitigate for the increased amount of traffic through the village as the result of development
- · Reduce the amount of on-street parking
- Maintain the businesses by providing what they need to stay within the parish
- Develop and expand the existing facilities in a sustainable manner

Ideas for Objectives - Housing

- · Allow no net loss of Green Belt in the Parish
- · Ensure housing growth is organic
- Enable small infill developments in pockets of land that can accommodate it sympathetically
- Provide a mix of housing to accommodate downsizing for older people and returning families including starter homes
- Guide design of homes to be sympathetic to surrounding buildings & conservation areas, have sufficient off-road parking spaces and appropriately sized gardens

A Vision

Use the Vision produced by the Communications Group as a draft:

The Thundridge Neighbourhood Plan will guide the future evolution of the villages of Wadesmill, Thundridge and High Cross over the next 15 years. It will aim to preserve the historic character of the villages, protecting and promoting them, being aspirational in planning their futur ensuring a thriving, sustainable rural con

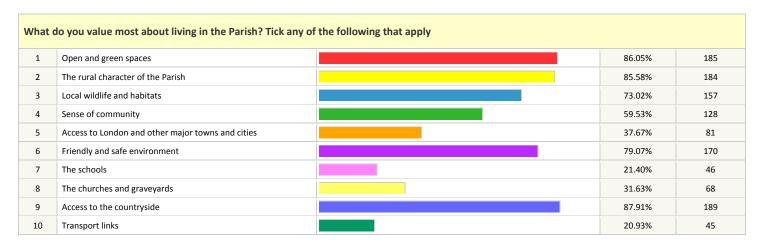
Action Points

- Collection of Evidence
- Gaps in Evidence
- · Recording of Meetings
- Using Dropbox survey results are here: https://www.dropbox.com/sh/tjjx6168ksreo67/A ABKjpWZgtnEl2xwoF0mZ4nZa?dl=0
- Involvement of others
- Next consultation exercise end of June?
- Where, when, how....

DONM for the three groups – 5th June (to be arranged by group leaders) Jed to attend Housing Group, Jacqueline on holiday.

The Parish of Thundridge

A selection of Neighbourhood Plan survey data



If the Parish is to grow and develop what do you think that further development should include?									
			Response Percent	Response Total					
1	Building inside the village boundaries		46.95%	77					
2	Building outside village boundaries		51.83%	85					
3	Development in private gardens		22.56%	37					

		Respons Percen	
1	Accessible	16.36%	35
2	Affordable	18.69%	40
3	Rural	82.24%	176
4	Environmentally forward-thinking	25.70%	55
5	Friendly	73.36%	157
6	Prosperous	14.95%	32
7	Safe	74.77%	160
8	Traditional	40.19%	86
9	Tranquil	56.07%	120
10	Vibrant	2.80%	6
11	Historical	28.04%	60
12	Attractive	46.73%	100
13	Thriving	23.83%	51

		Response Percent	Response Total
1	Home Farm	68.25%	144
2	Barwick Manor Farm	62.56%	132
3	Marshall's Farm	66.82%	141
4	Rennesley Farm	63.03%	133
5	Sawtrees Farm	62.09%	131
6	Sutes Farm	68.72%	145
7	Oakley Coachbuilders	60.19%	127
8	Rennesley Works	38.86%	82
9	Max Wright	48.34%	102
10	Biffa Landfill	14.22%	30
11	Hanbury Manor	90.52%	191
12	The Anchor	88.15%	186
13	The Feathers	93.84%	198
14	The Sow and Pigs	86.73%	183
15	The White Horse	72.99%	154
16	Thundridge Village Stores	91.00%	192
17	Jet Petrol Station	90.05%	190
18	Thundridge Business Park	51.66%	109
19	Ermine Point Business Park	30.81%	65
20	The Yard (Builders Yard, Cambridge Rd, High Cross)	31.75%	67

		Response Percent	Response Tota
1	Sewerage systems	24.29%	51
2	Surface water drainage	44.76%	94
3	Water supply	8.10%	17
4	Electricity	7.14%	15
5	Gas	2.86%	6
6	Mobile phone reception	38.10%	80
7	Broadband	49.52%	104
8	Pavements	38.57%	81
9	Roads	63.81%	134
10	Cycle routes	22.86%	48
11	Improvement to village halls	31.43%	66
12	Community energy projects	15.24%	32
13	Sports facilities	21.43%	45
14	Recreational areas	45.71%	96
15	Allotments	17.14%	36

A selection of Neighbourhood Plan survey data

Do you regularly experience parking or access issues in these locations in the Parish? Please also indicate if you feel that parking restrictions and/or a cark park is required in that location

	Do not use	Yes	No	Parking restrictions required?	Car park required?	Response Total
Thundridge: Ermine Street	16.5% (26)	31.6% (50)	31.0% (49)	13.3% (21)	7.6% (12)	158
Thundridge: Village Hall	15.8% (23)	26.0% (38)	33.6% (49)	5.5% (8)	19.2% (28)	146
Thundridge: Business Park	18.1% (34)	23.4% (44)	17.6% (33)	20.2% (38)	20.7% (39)	188
Thundridge: St Mary's Church	27.2% (28)	15.5% (16)	46.6% (48)	1.0% (1)	9.7% (10)	103
Thundridge: The School	25.8% (32)	21.0% (26)	32.3% (40)	10.5% (13)	10.5% (13)	124
High Cross: North Drive	17.1% (24)	25.0% (35)	34.3% (48)	11.4% (16)	12.1% (17)	140
High Cross: Village Hall	17.9% (21)	19.7% (23)	46.2% (54)	3.4% (4)	12.8% (15)	117
High Cross: St John's Church	27.8% (27)	11.3% (11)	52.6% (51)	1.0% (1)	7.2% (7)	97
High Cross: The School	29.0% (29)	9.0% (9)	48.0% (48)	5.0% (5)	9.0% (9)	100

Rate your concern about the following	ng road safety issues fro	m 1-5 (1 very co	oncerning, 5 not	concerned).			
	N/A	1 (most)	2	3	4	5 (least)	Response Total
Pedestrian/wheelchair							-
Speed of cars	1.7% (3)	54.1% (98)	20.4% (37)	16.6% (30)	3.3% (6)	3.9% (7)	181
Lack of pavement	2.8%	25.0% (36)	18.1% (26)	20.1% (29)	12.5% (18)	21.5% (31)	144
Poor lighting	3.8% (5)	21.2% (28)	11.4% (15)	16.7% (22)	16.7% (22)	30.3% (40)	132
Potholes	0.6% (1)	49.7% (87)	22.3% (39)	14.9% (26)	7.4% (13)	5.1% (9)	175
Inconsiderate parking	1.2% (2)	50.3% (82)	21.5% (35)	12.3% (20)	7.4% (12)	7.4% (12)	163
Cycle							-
Speed of cars	5.4% (5)	47.3% (44)	19.4% (18)	15.1% (14)	5.4% (5)	7.5% (7)	93
Lack of pavement	9.8% (8)	8.5% (7)	1.2% (1)	18.3% (15)	15.9% (13)	46.3% (38)	82
Poor lighting	8.9% (7)	10.1% (8)	7.6% (6)	26.6% (21)	12.7% (10)	34.2% (27)	79
Potholes	3.3% (3)	51.1% (47)	17.4% (16)	13.0% (12)	8.7% (8)	6.5% (6)	92
Inconsiderate parking	6.7% (6)	24.7% (22)	23.6% (21)	13.5% (12)	11.2% (10)	20.2% (18)	89

The following relate to the type of parking provision developers should make within developments. East Herts District Council stipulates the number of spaces that should be included which is dependent on the size of the property.

	Yes	No	Don't know	Response Total
Should garages be included within parking space allocations?	42.2% (79)	40.6% (76)	17.1% (32)	187
Is communal parking preferable to private off-street parking?	27.2% (50)	54.3% (100)	18.5% (34)	184
Should allocated parking be designed so cars can be parked one behind the other within the plot boundary?	37.4% (68)	39.0% (71)	23.6% (43)	182
Should allocated parking be designed so cars can be parked next to each other within the plot boundary?	71.4% (132)	10.8% (20)	17.8% (33)	185
Post development, should garages be retained and prevented from conversion	57.3% (106)	19.5% (36)	23.2% (43)	185
Is on-street parking acceptable within new developments?	18.2% (35)	70.3% (135)	11.5% (22)	192
Should communal visitor parking be included within new developments?	88.4% (168)	3.2% (6)	8.4% (16)	190

Which of the following types of housing development do you feel would be acceptable in the Parish?

	Within Village Boundaries	On Edge of Village Boundaries	Outside Village Boundaries	Not Acceptable	Response Total
Infill on brownfield sites	36.6% (90)	23.6% (58)	23.6% (58)	16.3% (40)	246
Infill on greenfield sites	10.6% (20)	9.0% (17)	11.6% (22)	68.8% (130)	189
Infill in gardens of existing properties	30.1% (68)	15.0% (34)	14.2% (32)	40.7% (92)	226
Demolition of existing housing for development	25.7% (55)	15.0% (32)	14.5% (31)	44.9% (96)	214
Small - up to 6 plots on undeveloped land	27.4% (63)	27.0% (62)	21.7% (50)	23.9% (55)	230
Medium - 7- 20 plots on undeveloped land	8.7% (16)	12.0% (22)	13.7% (25)	65.6% (120)	183
Large - over 20 plots on undeveloped land	4.0% (7)	2.3% (4)	7.5% (13)	86.1% (149)	173
Development within the greenbelt	4.3% (8)	3.8% (7)	4.3% (8)	87.6% (163)	186
Demolition of existing business premises for housing	30.9% (73)	19.9% (47)	20.3% (48)	28.8% (68)	236

Which types and sizes of property do you think are needed in the Parish, or you would like to move to, if they were built? Please tick all that apply.

	1 bed	2 bed	3 bed	4 bed	5 bed	Not needed	Response Total
Flat	21.4% (18)	31.0% (26)	3.6% (3)	0.0% (0)	0.0% (0)	44.0% (37)	84
Maisonette	11.1% (8)	33.3% (24)	4.2% (3)	0.0% (0)	1.4% (1)	50.0% (36)	72
Terraced Housing	1.8% (2)	34.2% (38)	33.3% (37)	3.6% (4)	0.9% (1)	26.1% (29)	111
Semi Detached Housing	0.7% (1)	21.1% (30)	47.9% (68)	9.2% (13)	1.4% (2)	19.7% (28)	142
Detached Housing	0.0%	8.5% (13)	26.8% (41)	31.4% (48)	13.1% (20)	20.3% (31)	153
Mews Style Housing	1.9% (2)	25.9% (28)	32.4% (35)	8.3% (9)	2.8%	28.7% (31)	108
Bungalows	10.9% (16)	45.6% (67)	19.7% (29)	4.1% (6)	0.7% (1)	19.0% (28)	147
Other	3.6% (1)	3.6% (1)	7.1% (2)	3.6% (1)	0.0% (0)	82.1% (23)	28

A selection of Neighbourhood Plan survey data

If suitable properties were available in the Parish would you be interested in moving into a property that provided any of the following options? If so, please indicate approximate timescales.

	Next 5 years	5 - 10 years	10 - 15 years	No	Response Total
Upsizing	6.7% (11)	4.3% (7)	0.6% (1)	88.4% (145)	164
Downsizing	8.4% (15)	12.3% (22)	12.3% (22)	67.0% (120)	179
Same size but different style	5.6% (9)	4.3% (7)	3.7% (6)	86.4% (140)	162
Accommodating care/support needs (bungalow/annexe etc)	4.3% (7)	8.5% (14)	15.9% (26)	71.3% (117)	164
Closer to public transport	2.5% (4)	6.9% (11)	9.4% (15)	81.1% (129)	159
Need to change tenure (e.g. from renter to owner)	5.4% (8)	3.4% (5)	0.0% (0)	91.3% (136)	149
Current property meets existing and future needs and are therefore happy to remain here	23.3% (38)	16.0% (26)	35.6% (58)	25.2% (41)	163



"New houses in the area are so expensive and unaffordable to most people. Why can't developers build affordable housing?"

"Development should be restricted to smaller plots in order to ensure the village or parts of it are not totally swamped."

"Housing. I would like to see on any vacant plot, small semi detached houses suitable for young families."

"Develop 2 areas along Old Church Lane, Thundridge."

"Concern about the development creep from Ware North at the southern end of the parish. Green space should be maintained between our parish and Ware."

"I do not believe there is any need for further homes."

"If the Parish is to expand we need some more school and doctors surgeries, especially with the close proximity of Ware town housing developments."

"The increased parking along the road outside Thundridge Business Park is becoming hazardous – and it is always on the pavement."

"Really bad parking issues in North Drive."

"My greatest concern is the speed of traffic passing through Wadesmill in particular from High Cross to Village Hall Thundridge."

"Pot holes between The Sow & Pigs and A10 roundabout are dangerous."

"The roads are awful."

"Lack of dog bins or notices requesting dog owners to be responsible and clear up after their dogs."

"Public transport – lack of it late evenings and weekends."

"I am happy with the parish of Thundridge as it is and would not like to see any changes or development at all. "

"Landfill odour & sewerage smells by Hanbury Manor"

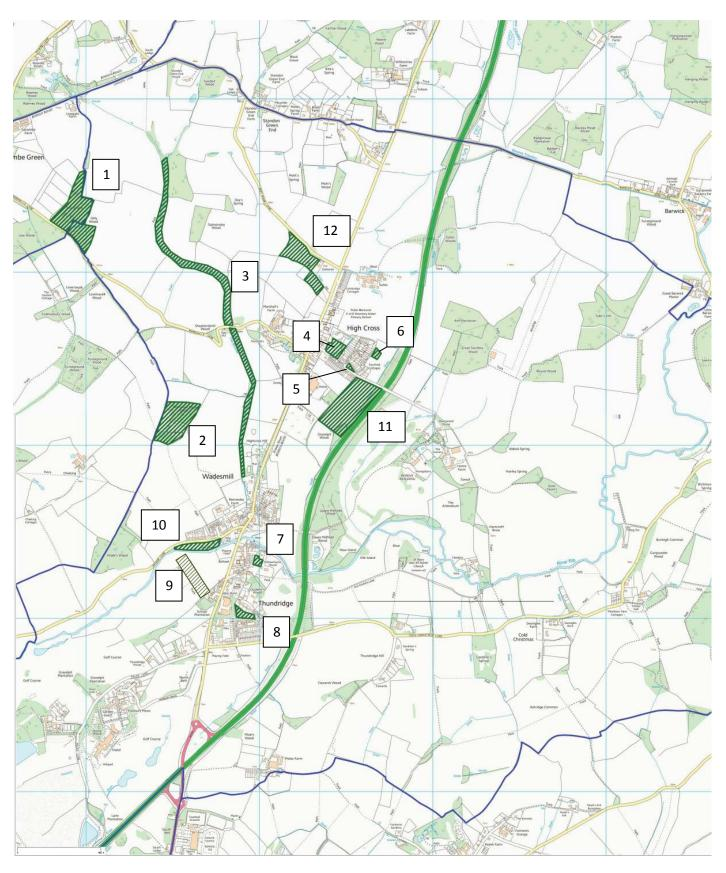
"Declining community participation"

"Broadband speed and mobile phone reception are the two biggest issues."

"The Thundridge Neighbourhood Plan will guide the future development and evolution of the villages years and retain its separation from the town of and hamlets of our rural Parish over the next 15 Ware.


safe, sociable and sustainable community in which planning its future and so ensuring an attractive, character of the Parish, and be inspirational in It will conserve the traditional and tranquil to live and work."

Green Spaces



- 1 Dilly Wood
- 2 Rennesley Gardens and Castle
- 3 The Bourne
- 4 -Glebe Field
- 5 The Green North Drive
- 6 Back Road Wood off Noth Drive
- 7 Jean's Orchard
- 8 The Pit
- 9 Thundridge Allotments
- 10 Anchor Lane Meadow
- 11 Gravel Pit Park
- 12 Football Fields and Meadow

Local Green Spaces (1)



Local Green Spaces (2)



Local Green Spaces & Priority Views Introduction

Local Green Spaces

designated through the Neighbourhood Plan. They will then have a level of Green spaces, which are considered special to the local community, can be protection similar to Green Belt Land. They must be close to a village or hamlet, have special local significance for their beauty, tranquility, wildlife etc. and not be larger than 10 ha.

We have assessed 12 green spaces which are shown on the following boards.

Priority Views

Our selection of the best can be seen in the photographs on the map of the Parish. There are many lovely views in and around Thundridge, Wadesmill and High Cross.

Local Green Space Assessment Evidence

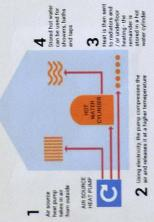
				Evidence			
							:
S #	Site description	Beauty	Intrinsic local character	Historical significance	Recreational	Natural wildlife	Other information
1	Dolly Wood	Ancient Hornbeam Coppice. Wild Daffodiles	ce. Boundary bank the parishes N/A of Thundridge and Sacolme		Popular beauty spot	Popular beauty spot Deer, Foxes, Badgers, Bats and other small birds Potential for ecology and animals. Wild Bluebells and Daffodiles. Hornbeam and Sweet Chestnut trees.	Potential for ecology protection.
2 8	Rennesley Gardens and Castle	Views across the Parish	Mott and Bailey	N/A	N/A	Deer, Munjac, Rabbits	Potential for ecology protection.
		Ancient trees and wild flowers	Formed by glacial runoff	Iron Age earthworks present	Public right of way	This is a steep-sided, wooded valley which is a Potential for habitat for badgers, woodpeckers, buzzards and protection. kites as well as smaller birds and animals. It is	Potential for ecology protection.
3 T	The Bourne				•	prone to occassional severe floodingwith a stream running the length of the valley.	
		Views of St. John's Church	al green space to High		N/A	Wild flower meadow which has not been	
4	Glebe Field	the listed rectory	Cross	the rectory.		cultivated.	
5	5 The Green North Drive	N/A	Play area for children	N/A	Play area	N/A	
6 B	Back Road Wood off North Drive	N/A	Wooded childrens' play area.	N/A	Play area	N/A	
7	7 Jean's Orchard	Old fruit trees in a grassedopen space	Ancient orchard	N/A	N/A	The area is undisturbed so a range of wild life passes through. Also many wild flowers as it is not cultivated	
		N/A	Play area for children	Within this area is a feature Play area which is the remaining mound of Thundridge Post Windmill. The windmill was demolished in the 1870's		Wild flowers.	
8	8 The Pit						
1 6	9 Thundridge Allotments	N/A	Providing areas of cultivation	N/A	Growing produce for N/A consumption.	N/A	
10 A	10 Anchor Lane Meadow	Riverside meadow	N/A	N/A		Herons Kingfishers, ducks and other waterside wild life.	Flood Pain
11	11 Gravel Pit Park	Parkland with ancient trees Ancient Meadow		Capability Brown Landscape	Public right of way	Wild flower meadow. Small rodents and owels.	Potential for ecology protection.
12 F	12 Football Field and Sutes Meadow	N/A	Ancient Meadow		Public right of way	Ancient pollarded Oaks and wild flowers.	

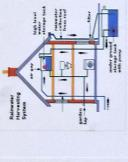
RE-NEWABLE ENERGY

Europe, with housing accounting for around a quarter of all UK The UK has one of the least energy efficient housing stocks in energy use and CO2 emissions.

80% by 2050; yet at the current replacement rate, around 70% of and tackle fuel poverty is through improving the energy efficiency buildings that will be in use in the 2050s already exist. It is clear that the most cost effective way to reduce UK carbon emissions The government has committed to reducing CO2 emissions by of existing buildings,

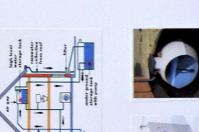
















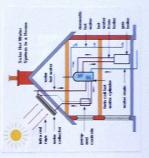






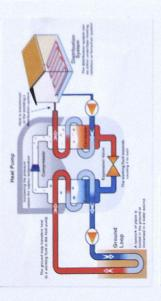








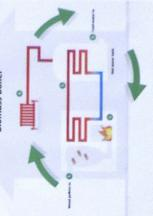








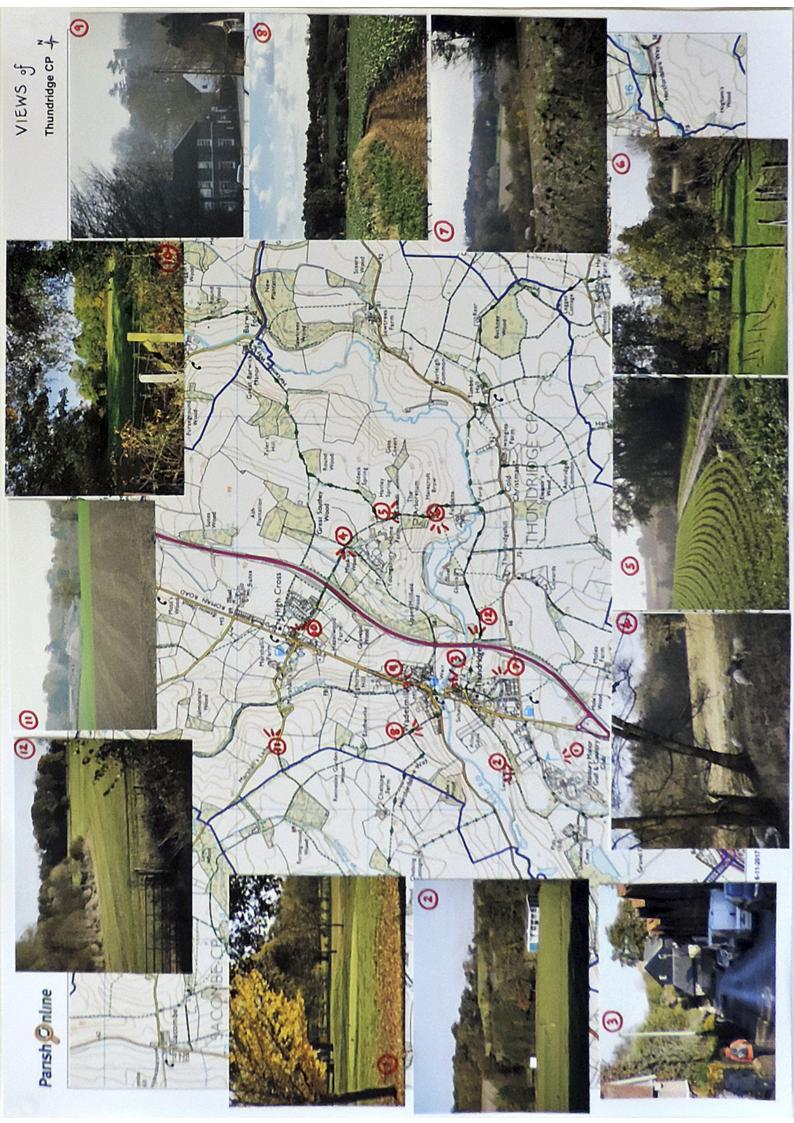
Biomass Boile



How you benefit from Renewable Energy

- · Reduces your bills
- Receive a return from government cash back schemes Renewable Heat Incentive Feed-in Tariff

 - · Reduces your carbon foot print
 - · Helps you meet planning constraints



Non-listed Heritage Assets

These special features will be mentioned in the Plan:

St Mary's church, Thundridge designed by Benjamin Ferry in 1853 with money from the Hanbury family.

<u>The Cattle Creep</u>, Thundridge, once used to move cattle under the A10, now used by the children of Thundridge primary school to reach their playing field in safety.

The Post Mill mound Thundridge, near the Pit and not far from the Windmill public house (now closed). The Post Mill was pulled down in 1870, just leaving the mound.

The Puller family vaults in St John's Church yard High Cross and the Hanbury family vaults in St Mary's Church yard Thundridge. These two families helped to shape much of the history of both villages and their legacy is still seen today.

The Grave of Arthur Martin-Leake Double VC and Bar is to be found in a quiet corner of St Johns church, High Cross. He won his first VC during the Boer War and his second one during the Balkan War, 1912-13 and finally to Flanders where he won the bar to his VC. His connection with High Cross was because he spent his childhood at the family home of Marshalls and died there in 1953 aged 79. A plaque commemorating his achievements is to be found by the lychgate of the church.

A Meridian post is to be found in Cold Christmas near to the house "Swangles". There was a Meridian post placed in the year 1984, wherever the Meridian line crossed a public highway.

Several large examples of <u>Hertfordshire Conglomerate</u> (<u>pudding stone</u>) are to be seen at Sutes Farm, High Cross.

OBJECTIVES - ENVIRONMENT

- PROMOTE THE USE OF RENEWABLE ENERGY IN NEW DEVELOPMENT AND ENCOURAGE RETROFITTING OF EXISTING PROPERTIES TO REDUCE THE ENVIRONMENTAL IMPACT OF AN INCREASING NUMBER OF RESIDENTS IN THE PARISH
- PRESERVE AND ENHANCE THE CHARACTER OF THE BUILT ENVIRONMENT IN THE VILLAGES AND RECOGNISE THE IMPORTANCE OF HERITAGE ASSETS INCLUDING CONSERVATION AREAS, LISTED BUILDINGS AND OTHER HISTORIC FEATURES
- MAINTAIN IMPORTANT VIEWS AND PROVIDE EXTRA PROTECTION FOR THE MOST SPECIAL GREEN SPACES FOR FUTURE GENERATIONS TO ENJOY
- RAISE AWARENESS AND APPRECIATION OF THE FLORA AND FAUNA IN THE PARISH AND PROMOTE CONSERVATION AND IMPROVEMENT OF BIODIVERSITY, PARTICULARLY IN THE RIVER RIB CORRIDOR

BUSINESS AND EMPLOYMENT IN THE PARISH

- There are approximately 40 businesses in the Parish.
- A survey was carried out with an approximate 25% response rate with the following results:
- The businesses offer a variety of services including:
 - 1. Construction
 - 2. Waste Management
 - 3. Automotive
 - 4. Small/light industry
 - 5. Manufacturing
- Consist of local, national and international businesses.
- Businesses benefit from:
 - 1. Proximity to London
 - 2. Country environment
 - 3. Local employment and customers
- Assistance to help expand and maintain current businesses:
 - 1. Parking
 - 2. Additional space for expansion
- 75% of the businesses which responded to the survey are intending to remain in the Parish for the next 5 10 years.
- Over 100 people are employed in the businesses that responded to the survey of which seven live in the parish and 49 live within five miles.
- Almost all of the employees travel to work by car. However, some employers encourage car share and cycle to work schemes.
- Of those residents who answered the Thundridge Parish Neighbourhood Plan Survey:
 - 1. 84% use both shops (Thundridge and Spar in High Cross)
 - 2. 88% use the petrol station in High Cross
 - 3. 90% use the pubs
 - 4. 24% use the Hotels and B & Bs

WHAT IS AN ASSET OF COMMUNITY VALUE

In England, an Asset of Community (ACV) is land or property of importance to a local community which is subject to additional protection from development under the Localism Act 2011.

Voluntary and community organisations can nominate an asset to be included on their local authority's register of assets of community value.

WHAT HAPPENS IF AN ASSET IS LISTED AS AN ASSEST OF COMMUNITY VALUE

A moratorium will be applied when a listed asset is put up for sale.

There is an initial six-week interim period, during which a community group must express interest in bidding. If one does, there is a six-month moratorium beginning from when the asset is put up for sale, i.e. including the six-week interim period, to allow a community interest group to put a bid together.

The right to bid, is not the same as the right of first refusal, the seller is free to ignore the bid at their discretion.

After a moratorium period has ended, another moratorium period cannot begin for a further 12 months.

PLEASE USE YOUR COLOURED DOTS TO IDENTIFY WHICH FOUR YOU WOULD LIKE TO NOMINATE SHOULD THE NEED ARISE

TRANSPORT AND PARKING

The number 331 bus goes through the parish from Royston Tesco to Hertford bus station and vice versa and stops at:

- Thundridge, Sow and Pigs Public House; Thundridge Village Hall.
- Wadesmill the Feathers Inn.
- High Cross, White Horse Public House; Cambridge Cottages; Barwick Lane
- There are 13 buses per day travelling northwards through the parish the earliest arriving at the Sow and Pigs at 06.25 and the latest at 19.14.
- Travelling Southwards there are 14 buses, the earliest arriving at the Lamb and Flag in Colliers End at 06.55 and the latest at 20.10.
- There are no buses on Sundays.
- There are no further transport services or links to this parish.
- Hertford Bus station is the nearest hub for further national bus links and Ware station is the closest rail link.

Road links are good to Hertford and Ware on the C168 which links with the A120 to Bishops Stortford/Stansted Airport and A10 to Buntingford and Royston.

Results from the Thundridge Parish Neighbourhood Plan survey showed that:

- 75% thought that the buses were not frequent enough.
- 40% commented on the lack of a weekend service.
- 62% would use the bus service if it was more frequent.

Parking on road side - problems:

- Blocking of what is still a main road even though it is now classified as a C road.
- When the A10 is closed re accidents, the traffic is rerouted through the parish.
- There is a problem with parking on the hill from Wadesmill up to Thundridge and again through High Cross and Colliers End.

Solutions:

- Providing land for parking bays where possible.
- Any new development to have sufficient parking for number of cars per household.
- Providing land for extra parking in the vicinity of the problem areas ie Thundridge Hill.
- Using existing unused land ie car park behind The White Horse in High Cross and The Sow and Pigs in Thundridge.

OBJECTIVES – FACILITIES AND SERVICES

•	DEVELOP AND EXPAND THE EXISTING FACILITIES IN A SUSTAINABLE MANNER, MAKING BETTER USE OF OUR GREEN SPACES AND PROTECTING OUR ASSETS OF COMMUNITY VALUE (ACV)
	○ Cycle ways
	Additional Community Centre
	Amenities for teenagers
	O Renew/expand Wodson Pavilion
	○ Tennis courts
•	MAINTAIN THE BUSINESSES BY PROVIDING WHAT THEY NEED TO STAY
	WITHIN THE PARISH
	Increase parking
	Larger/additional units
	 Maintain a sustainable community and country atmosphere
	Enhanced broadband
	Maintain/enhance footpaths and pavements
•	PROVIDE BETTER CAR PARKING FACILITIES AND SO REDUCE THE AMOUNT
	OF ON-STREET PARKING
	O Ensure future housing and business development have sufficient parking
	O Provide land for parking bays where available
	 Use existing unused land eg pub car parks

ENCOURAGE TOURISM AND VISITORS TO THE PARISH'S MANY HISTORICALLY IMPORTANT SITES OF INTEREST

- o Signage
- o Maintain the rural character of the parish
- Protect and make use of a number of Assets of Community Value (see other display board for more explanation)

Housing Group Objectives

- Understand the housing needs of the parish from census and survey data
- Evaluate desires regarding key issues such as
- Design
- Density
- Parking
- Sustainability and environmental impact
- Determine housing policies that will ensure those needs are delivered
- Identify sites that are available for development
- Assess available sites
- Identify sites that are most suitable for delivering the needs of the parish

Housing Statistics

- 33% of survey respondents would be interested in downsizing over next 15 years
- 29% would be interested in moving to accommodate care/support needs if suitable properties were available
- 27% of houses are currently in single occupancy
- 14% of properties are single occupied by over 65s
- 34% of properties are occupied by 2 people
- Only 8% of properties are 1 bed and 24% are 2 bed houses
- Villages have a higher proportion of 4 and 5 bed houses than East Herts, East of **England and England averages**

Housing Group Draft Policy Direction

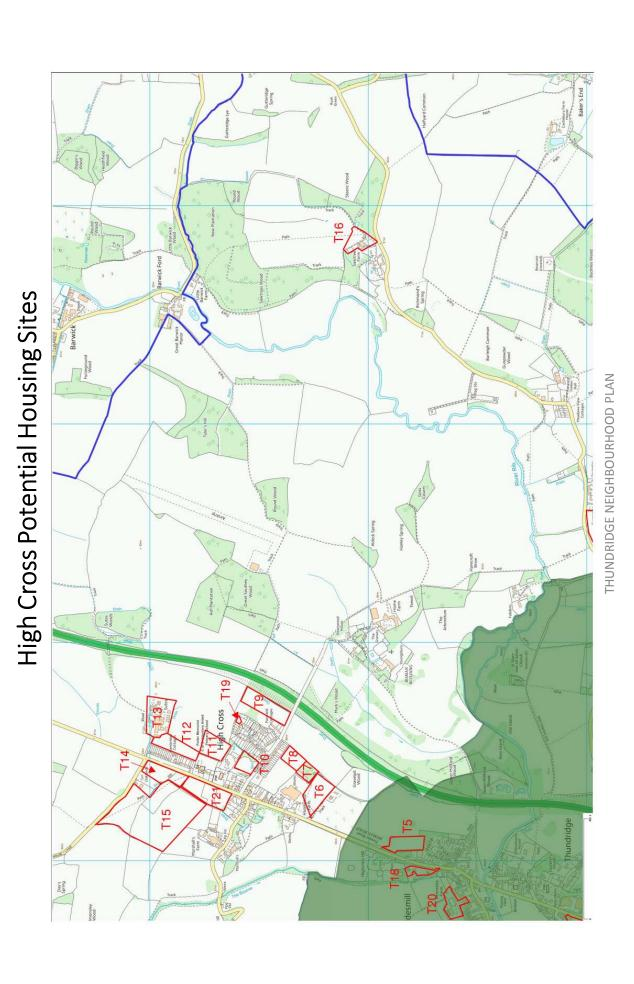
- Petition to extend the greenbelt to incorporate High Cross to compensate for loss of greenbelt in south of Parish
- Growth of villages to be organic smaller developments of around 6 dwellings or fewer
- Small infill developments are acceptable
- Focus of new developments should be 1, 2 and 3 bedroom properties
- Purpose of smaller property sizes is to meet need due to lack of supply, encourage downsizing to free up under occupied properties, provide access to affordable property for people to get onto housing ladder
 - Bungalows, terraced housing and semi detached properties particularly desirable
- Four and five bedroom properties are to be discouraged due to lack of local demand
- Mix of housing tenures required, especially shared ownership
- External appearance to be in keeping with existing housing mix but not to be uniform across developments
- Housing to be built to high energy efficiency standards and incorporating renewable energy
- Sufficient off road parking to be provided higher than East Herts average with parking provision to be side by side and with visitor parking provided on developments
- Housing density to be in keeping with the surrounding area

Housing Group Site Assessment Criteria

CALIFORE CONSTITUTION
Is the site located in the Greenbelt?
Where is site relative to proposed village boundary?
MAJOR CONSTRAINTS
Density of Proposed Development
Does the site have features of significance for biodiversity e.g (SSIs, TPOs, wildlife designations, protected species etc)?
Is the site in an area of flood risk?
Is there direct highway access?
Can the site be classified as infill?
Would the development of the site be compatible with the needs of the surrounding area?
Are there any archaeological constraints on the site?
Is the site in a Conservation area?
Is the site a greenfield/garden/brownfield site?
Would development of the site constitute loss of a significant open space important to the character of the village?
Would development of the site affect the setting of listed buildings or monuments?
Would development of the site constitute organic growth in the village?
Is the site available for development within the plan period?
Does the site include areas of best and most versatile agricultural land (ALC Grade 2 or 3a)
Would the development impact the setting of the village or any of the designated important views?
ADDITIONAL CONSTRAINTS
Can the site be connected to the foul sewer?
Does the site contain any watercourses?
Does the site have utilities or ready access to utilities?
Has the site got a history/risk of contamination?
Is the site readily accessible to Thundridge, Wadesmill or High Cross?
Is the site currently used for employment purposes?
Is the topography of the site suitable for development?
Do any footpaths/POW cross the site?
Are there any adverse geological features on the site?
Is the site connected with public transport?
Is there previous planning history on the site?
Are there any safety issues relating to the site and/or its setting? E.g. relationship to schools/play grounds etc


Thundridge and Wadesmill Potential Housing Sites


THUNDRIDGE NEIGHBOURHOOD PLAN





























































Comments for Facilities & Services from Public Consultation - 11th Nov 2017

Objectives comments (brackets indicate where parishioner live):

- 1. Keep it green. (Out of district)
- 2. Traffic calming and monitoring needs consideration if these/some of these plans go ahead. (Out of district)
- 3. Why is not the White Horse High Cross protected as a village asset. (SG12)
- 4. Need to closely consider parking issues when discussing new plots for development. (SG11)
- 5. Tennis court base a club on Hanbury Manor court. (SG12)
- 6. Need more public parking in High Cross eg. relieve road parking in North Drive and Poplar Close. (SG11)

Business and Employment comments:

- 1. Enough parking at business extra on site parking. (Hamlets)
- 2. Lorries delivery getting bigger and delivery vans need to be able to turn/unload on business areas. (Hamlets)
- 3. Business need room to expand, happy to stay but will need to grow.(Hamlets)

Transport and Parking comments:

- 1. Buses need to be more frequent and run later. This would be good for those unable to get out any other way eg. elderly, cuts down on multi-car journeys therefore better for the environment. (Out of district)
- 2. Make suitable car parking on land opposite the village hall (The Common), the lane that leads to the allotments/cricket ground. (SG12)
- 3. If we increase the population that need the bus almost everyday eg. under 16's you need more families to come in and they would usually require 3 beds. (SG11)

Assets of Community Value comments and votes:

Thundridge Village Hall - The hall is not used enough by local people. (SG12) 29 yellow stickers.

High Cross Village Hall - no comments. 19 yellow stickers.

High Cross Spar shop and petrol station - no comments. 29 yellow stickers.

The Allotments, Thundridge - no comments. 23 yellow stickers.

Feathers Inn, Thundridge - no comments. 26 yellow stickers.

Thundridge Sports Field - This is a pretty open space. (SG12) 12 yellow stickers.

Thundridge Village Stores - 20 yellow stickers.

This shop must be saved for the community AS A SHOP (SG12)

Could do with slightly later opening hours. (SG12)

Village shop very important. Need areas people can meet and talk. (Hamlets)

We need the village shop to stay open. It is vital for the village with longer opening hours. (SG12)

Other comments - The 'Anchor' is a double wealden hall house. (Out of district)

Glebe field is huge community asset value. (SG12)

<u>Comments from sheets entitled Thoughts, feedback and proposals on the Objectives for Facilities and Services from public consultation 11/11/17.</u>

- The bus service need more people to use it, if business and housing is increased this will help.
- 2. What about schools? The schools are full now and our children will receive a lesser service should many more children need to attend. The 'village school' feel would be lost which is one of the reasons we moved here.

Comments from sheets entitled Thoughts, feedback and proposals on Business and Employment from public consultation 11/11/17.

- 1. Pub car parks are private land so how is extended parking there going to actually work?
- 2. Car parking on roads are the BEST form of traffic calming, much better than the ridiculous chicanes etc which are problem makers. There are no problems in Barkway or Barley with speeding vehicles.

Comments from the sheets entitled Thoughts, feedback and proposals on the Assets of Community Value from public consultation meeting held 11/11/17.

- 1. Why wasn't the Anchor selected for a community asset?
- 2. Feathers is great for local community, but note this is due to the current manager. If seen as important should look for long term commitment from Greene King.
- 3. Why is the White Horse not a community asset?
- 4. Why is the Sow and Pigs not a community asset. Sow and Pigs should be a community asset.
- 5. The Village Stores are up for sale with the residential accommodation. What is the future of the Village Store? It is needed for many reasons and it would be a shame if it closed especially as some residents rely on it.
- 6. DO NOT EXPAND AND DEVELOP OUR VILLAGES THEY NEED PROTECTING.
- 7. The village shop will be needed if the village is expanded. It should be sold as a going concern.
- 8. Please list Glebe field as an ACV. This will 'protect it' from future planning requests.
- 9. High Cross village hall very limited parking space.
- 10. Glebe field in High Cross is an asset too. Very important to character of village, partly why I moved here.
- 11. The Glebe field in High Cross is an asset and should be included here.
- 12. Important as no other petrol stations are in the immediate area.
- 13. The Marshalls fields in front of the church and school are a far greater asset than Glebe field when it comes to views and is an iconic vista of the village. Its value ecologically is very valuable.

Comments from sheet entitled The Parish of Thundridge (Map) from public consultation meeting held 11/11/17

Agree with the importance of keeping 'villages' apart from towns – maintains rural character and 'british tradition' - OOP

Its bad enough that Ware is planning to build 1000-1500 houses. Let's keep this village a parish not a town extension – SG12

It's important to keep the boundaries to prevent the villages joining. Farm land is important especially as we are leaving the EU. Development of farmland should be avoided. SG11

Comments from sheet entitled A selection of Neighbourhood Plan survey data from public consultation meeting held 11/11/17

Residents parking only – SG12

If the village grows the infrastructure will all give way. – SG12

I agree (with above) – SG12

Keep building on land, they don't make land any more ! - SG12

Local business – will use good ? business ?? – SG12

North Drive parking issues as indicated this week when police called. Maybe green made smaller for parking spaces – SG12

Growth must be accompanied by an increase of infrastructure in good time – SG11

If we increase in size the schools will need to grow – SG11

To support local people you should support local schools – SG11

Building should be proportionate to the size of the village. If the recommendations of the East Herts Plan were taken into account very few houses would be built- approx 20 over the next 15 years. There is too much greed from developers and land owners. – SG11

Increase in population will lead to more traffic and add to existing parking issues. More traffic = increased pollution . - OOP

Cycling is the only silent form of travel and environmentally friendly in many other ways. – OOP

Housing. Bungalows for retired people needed – not more executive houses – SG12

Young families are not able to stay in the village – too expensive and not the right kind of housing – SG12

Space for any of the above not available (Indicate top 5 features which are most important for housing developments) – SG12

Future developments should be restricted to infill (brownfield) and small developments (brownfield). – SG11

To get new generations into the village and stop our ageing population we will need bigger plats to make them more affordable then you will get more parking. – SG11

Housing Group Objectives

Appendix 4c

- Understand the housing needs of the parish from census and survey data
- Evaluate desires regarding key issues such as
- Design
- Density
- Parking
- Sustainability and environmental impact
- Determine housing policies that will ensure those needs are delivered
- Identify sites that are available for development
- Assess available sites
- Identify sites that are most suitable for delivering the needs of the parish

Housing Statistics

- 33% of survey respondents would be interested in downsizing over next 15 years
- 29% would be interested in moving to accommodate care/support needs if suitable properties were available
- 27% of houses are currently in single occupancy
- 14% of properties are single occupied by over 65s
- 34% of properties are occupied by 2 people
- Only 8% of properties are 1 bed and 24% are 2 bed houses
- Villages have a higher proportion of 4 and 5 bed houses than East Herts, East of **England and England averages**

Housing Group Draft Policy Direction

- Petition to extend the greenbelt to incorporate High Cross to compensate for loss of greenbelt in south of
- Growth of villages to be organic smaller developments of around 6 dwellings or fewer
- Small infill developments are acceptable
- Focus of new developments should be 1, 2 and 3 bedroom properties
- Purpose of smaller property sizes is to meet need due to lack of supply, encourage downsizing to free up under occupied properties, provide access to affordable property for people to get onto housing ladder
- Bungalows, terraced housing and semi detached properties particularly desirable
- Four and five bedroom properties are to be discouraged due to lack of local demand
- Mix of housing tenures required, especially shared ownership
- External appearance to be in keeping with existing housing mix but not to be uniform across developments
- Housing to be built to high energy efficiency standards and incorporating renewable energy
- Sufficient off road parking to be provided higher than East Herts average with parking provision to be side by side and with visitor parking provided on developments
- Housing density to be in keeping with the surrounding area

Housing Group Site Assessment Criteria

CRITICAL CONSTRAINTS
Is the site located in the Greenbelt?
Where is site relative to proposed village boundary?
MAJOR CONSTRAINTS
Density of Proposed Development
Does the site have features of significance for biodiversity e.g (SSIs, TPOs, wildlife designations, protected species etc)?
Is the site in an area of flood risk?
Is there direct highway access?
Can the site be classified as infill?
Would the development of the site be compatible with the needs of the surrounding area?
Are there any archaeological constraints on the site?
Is the site in a Conservation area?
Is the site a greenfield/garden/brownfield site?
Would development of the site constitute loss of a significant open space important to the character of the village?
Would development of the site affect the setting of listed buildings or monuments?
Would development of the site constitute organic growth in the village?
Is the site available for development within the plan period?
Does the site include areas of best and most versatile agricultural land (ALC Grade 2 or 3a)
Would the development impact the setting of the village or any of the designated important views?
ADDITIONAL CONSTRAINTS
Can the site be connected to the foul sewer?
Does the site contain any watercourses?
Does the site have utilities or ready access to utilities?
Has the site got a history/risk of contamination?
Is the site readily accessible to Thundridge, Wadesmill or High Cross?
Is the site currently used for employment purposes?
Is the topography of the site suitable for development?
Do any footpaths/POW cross the site?
Are there any adverse geological features on the site?
Is the site connected with public transport?
Is there previous planning history on the site?
Are there any safety issues relating to the site and/or its setting? E.g. relationship to schools/play grounds etc

THUNDRIDGE NEIGHBOURHOOD PLAN

Ware North Development

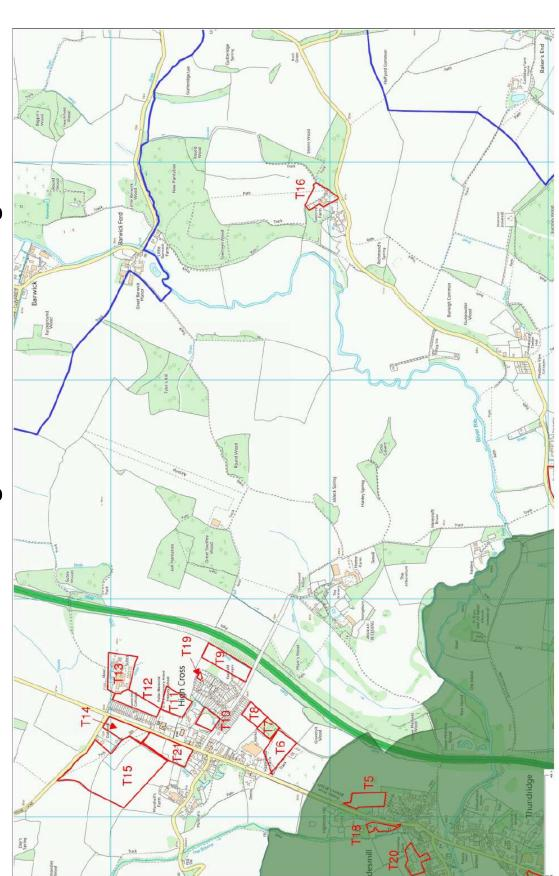
- Land grab has area (small) north of Moles Farm how will residents
 exit onto old A10 when their lane passes through new development
 and residents of new Ware North can only exit onto Fanhams Hall
 road?
- Ware Residents Group at planning inspector meeting meeting on 8th
 November at Wallfields made strong point of coalescence of Ware
 North impacting on Thundridge almost continuous urban sprawl.

 No Thundridge representatives attended.
- If neighbourhood plan permits housing plots between A10 junction and Sow and Pigs, this will reduce significantly any defence against coalescence and use of green belt as Thundridge plan would permit this from other direction. Therefore Ware North and Thundridge will merge. Neighbourhood plan therefore needs to resist this.

playing field and pavilion at Cold Christmas Lane. Gets excess cars between Ware and Thundridge Extra Car Park required for the Keep site T2-T1 open farming land. Green belt buffer zone Wadesmill Village status not 87% reject development on existing greenbelt in village on the road when football Lets keep Thundridge and make it more than that. matches on. Thundridge and Wadesmill Potential Housing Sites

THUNDRIDGE NEIGHBOURHOOD PLAN

High Cross Potential Housing Sites



Development should not be

T21, T15, T14 etc completely change the nature of the village

High Cross has already increased by over 1/3 with Canterbury Park.

As a now Category 2 village, building should be very limited.

NAME	11
ADDRESS	Cold Christmas Lane
SIZE OF PLOT	10430m² (1.043ha)
LOCATION	Next to Wodson Pavilion

- A greenfield site located next to Wodson Pavilion and opposite Windmill Cottages but outside the village boundary
- The site is located within the greenbelt and forms part of the buffer zone between Thundridge and Ware
- The land is classified as Agricultural Land ALC Grade 2
- Potential for 25 to 30 properties
- · Access to utilities and foul drainage believed to be ok
- Footpath crosses the site (terminates at A10 and little used)
- Location is within 100m of bus stop

Over development will join Ware to Thundridge. Where wil our village 80?

No support for development on edge of village boundary in the survey (less than 27% support this)


There will be no separation between Ware and Thundridge if T1/T2 approved as well as Ware North and East development being led by EHDC.

Area of land forming barrier between town and village should be retained.

Cold Christmas Lane and land to the south is the barrier between the planned building in Ware and Thundridge.

No building this side of the A10.

Worried about Ware and villages combining if T1-T2 are put in place.





NAME	Т2
ADDRESS	Cold Christmas Lane
SIZE OF PLOT	117000m² (11.7ha)
LOCATION	South of Wodson Pavilion

- A greenfield site located south of Wodson Pavilion and North of the A10. The site also adjoins site T1 and lies outside the village boundary
- The site is located within the greenbelt and forms part of the buffer zone between Thundridge and Ware
- The land is classified as Agricultural Land ALC Grade 2
- Potential for 280 to 350 properties
- Access to utilities and foul drainage believed to be ok although likely to require upgrading
- Footpath crosses the site (terminates at A10 and little used)
- Location is next to a bus stop

Seems a huge number of houses

– are the numbers
overestimated?

Enlarge Wodson Pavillion to Infant Nursery School. Make Thundridge School Junior only. Put Doctors surgery in new development. Planned development is too large as per Housing Group policy? 'Growth of villages to be organic – small developments of 6 or fewer'





T2 should be our 'green belt' between Ware and Thundridge

NAME	Т3
ADDRESS	Poles Lane
SIZE OF PLOT	12140m² (1.214ha)
LOCATION	Adjacent to Thundridge House

 A greenfield site located next to Thundridge House on Poles Lane which is outside the village boundary

• The site is located within the greenbelt - previous planning application for 1 large house rejected due to this • Potential for 30 to 36 properties – proposal for either 1 large property of five smaller dwellings

 Access to utilities and foul drainage for a small development likely to be ok

No Public Rights Of Way over the land

Location is within 400m of bus stop



context of this rural single lane This is a huge development in Poles Lane already over used. road. Hanbury Manor currently abuses pressure on Poles Lane needs to Poles Lane by forcing HGVs to use it rather than its own more suitable Hanbury Drive. This be resolved prior to any development.





NAME	Т4
ADDRESS	Poles Lane
SIZE OF PLOT	38180m² (3.81ha)
LOCATION	Opposite Sow and Pigs PH

- Pigs and bounded by Eleanor Close at the Northern boundary A greenfield site located off Poles Lane opposite the Sow and
- The site is located within the greenbelt
- Potential for 90 to 115 properties
- Utilities and foul drainage likely to require an upgrade
- No Public Rights Of Way over the land
- Location is within 100m of bus stop



field is very attractive. Poles Lane

Far too many houses and this

already can't cope with traffic.

Poles Lane will need upgrading.

field is very attractive. Poles Lane

Far too many houses and this


already can't cope with traffic.



NAME	T5
ADDRESS	Cambridge Road, Wadesmill
SIZE OF PLOT	$10000m^2$ (1.0ha)
LOCATION	Field behind Millfield



- The site is located within the greenbelt
- Potential for 24 to 30 properties
- Utilities and foul drainage likely to require an upgrade
- No Public Rights Of Way over the land
- Location is within 400m of bus stop






THUNDRIDGE NEIGHBOURHOOD PLAN

	High Boad High Cross
ADDRESS High	road, mgm cross
SIZE OF PLOT 1439	14390m² (1.44ha)
LOCATION Sout	South of Oakley Horseboxes


- A greenfield site located off High Road and adjacent (south) to Oakley Horseboxes site
- The site is located outside the greenbelt
- Potential for 35 to 43 properties
- Site adjacent to T7 and T8
- Utilities and foul drainage may require an upgrade
- No Public Rights Of Way over the land
- Location is within 400m of bus stop





NAME	77
ADDRESS	High Road, High Cross
SIZE OF PLOT	5300m² (0.53ha)
LOCATION	Adjacent to T6

No more development in High Cross. We have had 57 houses at Canterburyy Park in an original village of approx. 140 houses. That's more than enough.






- A greenfield site located behind Oakley Horseboxes
- The site is located outside the greenbelt
- Potential for 12 to 16 properties
- Site adjacent to T6 and T8
- Utilities and foul drainage may require an upgrade
- No Public Rights Of Way over the land
- Location is within 400m of bus stop

NAME	18
ADDRESS	High Road, High Cross
SIZE OF PLOT	6000m² (0.60ha)
LOCATION	Adjacent to T7

This area floods and takes water from off the East End of North Drive. If this is built on, North Drive will become a river.

All building aimed at High Cross. Only small developments should be allowed.





- A greenfield site located behind Canterbury Park and adjacent to T7
- The site is located outside the greenbelt
- Potential for 15 to 18 properties
- Site adjacent to T6 and T7
- Utilities and foul drainage may require an upgrade
- No Public Rights Of Way over the land
- Location is within 400m of bus stop

ADDRESS High Road, High SIZE OF PLOT 15000m² (1.5ha) LOCATION North Drive Adja	NAME T9	
		High Road, High Cross
		0m² (1.5ha)
		North Drive Adjacent to A10

. Cars, parking, traffic already at capacity.

Glebe Field should not be approved. That would be the last straw for High Cross. North Drive cannot support houses on Glebe Field.

Glebe Field vital for community asset value for High Cross





A greenfield site located behind Passfield Cottages and

The site is located outside the greenbelt

adjacent to A10

Potential for 35 to 45 properties

• Utilities and foul drainage may require an upgrade

No Public Rights Of Way over the land

Location is within 400m of bus stop

	T10
ADDRESS GIE	Glebe Field, High Cross
SIZE OF PLOT 70	7000m² (0.7ha)
LOCATION NO	North Drive

- A greenfield site located off North Drive to the South of The Rectory and Church
- The site is located outside the greenbelt
- Planning application was refused but is being appealed
- Proposal for 20 properties (28.5dph)
- Utilities and foul drainage may require an upgrade
- No Public Rights Of Way over the land
- Location is within 400m of bus stop



